

411 N. Ruby St., Suite 2, Ellensburg, WA 98926 CDS@CO.KITTITAS.WA.US Office (509) 962-7506 Fax (509) 962-7682

"Building Partnerships - Building Communities"

March 25, 2013

Kari Blanton Plum Creek Timberlands L.P. 999 Third Avenue Suite 4300 Seattle WA 98104-4096

RE: Plum Creek Intervening Ownership Application (SG-12-00006)

Dear Ms. Blanton,

The Kittitas County Community Development Services Department hereby grants conditional preliminary approval for the Plum Creek Intervening Ownership Application (SG-12-00006) subject to the following conditions:

- A recorded survey displaying the new acreage and lot dimensions of each parcel must be submitted to our office prior to final approval.
- Full year's taxes need to be paid for all tax parcel numbers per requirement of the Kittitas County Treasurer's Office.
 Please contact this office when this is accomplished as the Treasurer's office will not be aware of your pending application. No paper work or receipt is required just a phone call or an email will suffice.
- Please refer to the attached Kittitas County Public Works comment memo for information regarding additional requirements.

Approval of the Plum Creek Intervening Ownership Application (SG-12-00006) may be appealed to the Kittitas County Board of Commissioners upon request of any aggrieved party within 10 working days, and shall accordingly be eligible for final administrative approval after <u>April 5, 2013 at 5:00 p.m</u>. If you have any questions, please do not hesitate to contact our office.

Sincerely,

Jeff Watson Staff Planner

KITITAS CURNITY

KITTITAS COUNTY COMMUNITY DEVELOPMENT SERVICES

411 N. Ruby St., Suite 2, Ellensburg, WA 98926 CDS@CO.KITTITAS.WA.US Office (509) 962-7506 Fax (509) 962-7682

"Building Partnerships - Building Communities"

FINDINGS OF FACT AND CONCLUSIONS OF LAW

This matter having come before the Kittitas County Community Development Services for the intervening ownership permit application of Plum Creek Timberlands L.P. (File # SG-12-00006), makes the following Findings of Facts, Conclusions at Law and Decision related to the above referenced matter:

- Community Development Services finds that Kittitas County Code 17.08.327 stipulates that Intervening Ownership
 applications shall be processed consistent with Kittitas County Code 17.60B Administrative Uses.
- 2. KCC 17.08.327 provides that Intervening Ownership is: "A parcel of land which is physically separated from a main tract by a public road or ownership by utility, including irrigation entities."
- Community Development Services finds that Plum Creek Timberlands L.P. submitted an intervening ownership
 permit application on April 21st, 2011. A Notice of Application was issued on September 7th, 2012. This notice was
 mailed to government agencies, adjacent property owners, and the applicant as required by law.
- Community Development Services finds that the site proposed for the intervening ownership application is for a
 property located approximately 17 miles northwest of the City of Cle Elum, west of U Fish Road, in Section 35,
 T21N, R12E, WM in Kittitas County, bearing Assessor's map number 21-12-35000-0001.
- Community Development Services finds that Assessor's map number 20-16-10000-0016 is in fact divided by Burlington Northern Sante Fe Railroad right of way and Washington State Parks and Recreation right of way.
- Community Development Services finds that the granting of the proposed intervening ownership permit approval will not:
 - a. Be detrimental to the public health, safety, and general welfare;
 - b. Adversely affect the established character of the surrounding vicinity and planned uses; nor
 - c. Be injurious to the uses, property, or improvements adjacent to, and in the vicinity of, the site upon which the proposed use is to be located.
- Community Development Services finds the granting of the proposed intervening ownership permit is consistent and compatible with the intent of goals, objectives and policies of the comprehensive plan, and any implementing regulation.
- 8. Community Development Services finds that the following conditions are required for approval of the intervening ownership permit:
 - All requirements and conditions outlined in the comment letter dated June 27, 2011 from Kittitas County Public Works Department.
 - Full year's taxes need to be paid for all tax parcel numbers per requirement of the Kittitas County Treasurer's Office
 - c. A recorded survey displaying the new acreage and lot dimensions of each parcel must be submitted.

Based upon above mentioned Findings of Facts and Conclusion of Law the Plum Creek Timberlands L.P.intervening ownership permit (SG-12-00006) is hereby <u>approved</u>.

Veff Watson, Staff Planner

Date



411 N. Ruby St., Suite 2, Ellensburg, WA 98926 CDS@CO.KITTITAS.WA.US Office (509) 962-7506 Fax (509) 962-7682

NOTICE OF DECISION

TO: Applicant

Interested Parties (KCC 15A.06)

FROM: Jeff Watson, Staff Planner

DATE: March 25, 2013

SUBJECT: Notice of Decision

Plum Creek Timberlands L.P. Intervening Ownership Application (SG-12-00006)

Pursuant to RCW 36.70B.130 and KCC 15A.06, notice is hereby given that Kittitas County Community Development Services granted approval for the Plum Creek Timberlands Intervening Ownership Application (SG-12-00006) on March 20, 2013. The applicant, Plum Creek Timberlands L.P. property owner, is proposing to divide their parcel based on the intervening ownership of Burlington Northern Sante Fe Railroad right of way and Washington State Parks and Recreation right of way per Kittitas County Code 17.08.327. The site is located approximately 17 miles northwest of the City of Cle Elum, west of U Fish Road, in Section 35, T21N, R12E, WM in Kittitas County, bearing Assessor's map number 21-12-35000-0001.

Copies of the Community Development Findings of Fact and Decision as well as pertinent comments are attached. Other related file documents may be examined at the Kittitas County Community Development Services, 411 N. Ruby Suite 2, Ellensburg, WA 98926. (509) 962-7506 or found on line at: http://www.co.kittitas.wa.us/cds/current/administrative-use.asp.

Action by the Administrator is final unless an appeal in writing is filed with the Board of County Commissioners, together with the applicable fee, on or before **April 5th**, **2012 at 5:00 p.m.** The request shall conform to the requirements of KCC Title 15A.07, Project Permit Application Process of the Kittitas County Code.

From: Jeff Watson

Sent: Thursday, March 21, 2013 3:12 PM

To: legals@kvnews.com
Subject: Publication Request

Attachments: SG-12-00006 Plum Creek Notice of Decision Legal.docx

Please publish the attached on: Monday March 25, 2013

Thank You

Jeffrey A. Watson

Planner II

Kittitas County Public Works/Community Development Services

411 North Ruby

Ellensburg WA 98926

jeff.watson@co.kittitas.wa.us

509-933-8274

NOTICE OF DECISION

Plum Creek Timberlands L.P. Intervening Ownership Application (SG-12-00006)

Pursuant to RCW 36.70B.130 and KCC 15A.06, notice is hereby given that Kittitas County Community Development Services granted approval for the Plum Creek Timberlands Intervening Ownership Application (SG-12-00006) on March 20, 2013. The applicant, Plum Creek Timberlands L.P. property owner, is proposing to divide their parcel based on the intervening ownership of Burlington Northern Sante Fe Railroad right of way and Washington State Parks and Recreation right of way per Kittitas County Code 17.08.327. The site is located approximately 17 miles northwest of the City of Cle Elum, west of U Fish Road, in Section 35, T21N, R12E, WM in Kittitas County, bearing Assessor's map number 21-12-35000-0001.

Copies of the Community Development Findings of Fact and Decision as well as pertinent comments are attached. Other related file documents may be examined at the Kittitas County Community Development Services, 411 N. Ruby Suite 2, Ellensburg, WA 98926. (509) 962-7506 or found on line at: http://www.co.kittitas.wa.us/cds/current/administrative-use.asp.

Action by the Administrator is final unless an appeal in writing is filed with the Board of County Commissioners, together with the applicable fee, on or before **April 5th, 2012 at 5:00 p.m.** The request shall conform to the requirements of KCC Title 15A.07, Project Permit Application Process of the Kittitas County Code

DAILY RECORD/KITTITAS PUB C/O IDAHO STATE JOURNAL RECEIVABLES PO BOX 1570 POCATELLO ID 83204

ORDER CONFIRMATION

Salesperson: DANIELLE DECATO		
Acct #: 84066	Ad #: 859768 Status: N	
KITTITAS CO PUBLIC WORKS 411 N. RUBY ST, SUITE 1 ELLENSBURG WA 98926	Start: 03/25/2013 Stop: 03/25/2013 Times Ord: 1 Times Run: *** STD6 1.00 X 7.70 Words: 222 Total STD6 7.70 Class: 0001 LEGAL NOTICES Rate: LEG2 Cost: 66.22 # Affidavits: 1	
Contact: Phone: (509)962-7523 Fax#: Email: maria.fischer@co.kittitas.wa Agency:	Ad Descrpt: N/D PLUM CREEK SG 12-0000 Given by: * Created: dde18 03/21/13 15:36 .us, dora.vanepps@co.kittitas.wa.usLast Cha	
COMMENTS: COPIED from AD 782963		
PUB ZONE ED TP START INS STOP DR A 97 S 03/25 IN A 97 S 03/25	SMTWTFS	

AUTHORIZATION

Under this agreement rates are subject to change with 30 days notice. In the event of a cancellation before schedule completion, I understand that the rate charged will be based upon the rate for the number of insertions used.

Quote from Daily Record/Kittitas County Publishing (509) 925-1414 This ad will run as quoted unless cancellation is received. Please contact your sales rep 24 hours prior to first run date to cancel order.

Name (print or type)

Name (signature)

(CONTINUED ON NEXT PAGE)

DAILY RECORD/KITTITAS PUB C/O IDAHO STATE JOURNAL RECEIVABLES PO BOX 1570 POCATELLO ID 83204

ORDER CONFIRMATION (CONTINUED)

Salesperson: DANIELLE DECATO Printed at 03/21/13 15:42 by dde18

_____ Ad #: 859768

Status: N

NOTICE OF DECISION Plum Creek Timberlands L.P. Intervening Ownership Application (SG-12-00006)

Acct #: 84066

Pursuant to RCW 36.70B.130 and KCC 15A.06, notice is hereby given that Kittitas County Community Development Services granted approval for the Plum Creek Timberlands Intervening Ownership Application (SG-12-00006) on March 20, 2013. The applicant, Plum Creek Timberlands L.P. property owner, is proposing to divide their parcel based on the intervening ownership of Burlington Northern Sante Fe Railroad right of way and Washington State Parks and Recreation right of way per Kittitas County Code 17.08.327. The site is located approximately 17 miles northwest of the City of Cle Elum, west of U Fish Road, in Section 35, T21N, R12E, WM in Kittitas County, bearing Assessor's map number 21-12-35000-0001.

Copies of the Community Development Findings of Fact and Decision as well as pertinent comments are attached. Other related file documents may be examined at the Kittitas County Community Development Services, 411 N. Ruby Suite 2, Ellensburg, WA 98926. (509) 962-7506 or found on line at: http://www.co.kittitas.wa.us/cds/current/a dministrative-use.asp.

Action by the Administrator is final unless an appeal in writing is filed with the Board of County Commissioners, together with the applicable fee, on or before April 5th, 2012 at 5:00 p.m. The request shall conform to the requirements of KCC Title 17A.07, Project Permit Application Process of the Kittitas County Code.

Publish: March 25, 2013

From: Jeff Watson

Sent: Friday, March 15, 2013 9:41 AM **To:** kari.blanton@plumcreek.com

Cc:David@ConceptEng.com; campb@fairpoint.netSubject:SG-12-00006 Plum Creek Transmittal of Comments

Attachments: SG-12-00006 Plum Creek Master File Compressed 3.15.2013.pdf

SG-12-00006 Plum Creek

Please see the attached file for the transmittal of comments regarding the above application. Full documentation in its original scan quality may be found at:

http://www.co.kittitas.wa.us/cds/current/administrative-use.asp
The signed original letter with attachments has been sent via US mail to the address provided on the application, please feel free to contact me if you have additional concerns or questions. A decision on this file will be coming shortly.

Jeff Watson Planner II

Kittitas County Community Development Services 411 N. Ruby Street, Suite 2 Ellensburg, WA 98926 jeff.watson@co.kittitas.wa.us

P: 509.933.8274 F: 509.962.7682



"Building Partnerships-Building Communities"

All e-mail sent to this address will be received by the Kittitas County e-mail system and may be subject to Public Disclosure under RCW Chapter 42.56 and is subject to archiving and review by someone other than the recipient.



411 N. Ruby St., Suite 2, Ellensburg, WA 98926 CDS@CO.KITTITAS.WA.US Office (509) 962-7506 Fax (509) 962-7682

"Building Partnerships - Building Communities"

March 15, 2013

Kari Blanton Plum Creek Timberlands, L.P. 999 Third Avenue Suite 4300 Seattle WA 98104-4096

RE: Transmittal of Comments - Plum Creek Intervening Ownership Application (SG-12-00006)

Dear Ms. Blanton,

Enclosed are the comments received regarding the Plum Creek Segregation (SG-12-00006) during the comment period:

October 22, 2012 Washington State Parks and Recreation – Terrie Manning

October 12, 2012 Doug Campbell

October 9, 2012 Kittitas County Department of Public Works - Christina Wollman

Please review all comments and notify me of any questions. A decision will be issued based on the comments received.

Sincerely,

Jeff Watson Staff Planner

cc via email

David Hill - david@concepteng.com Doug Campbell - campb@fairpoint.net

From: Kari Blanton < Kari.Blanton@plumcreek.com>

Sent: Friday, March 08, 2013 3:51 PM

To: Jeff Watson

Cc: David@ConceptEng.com

Subject: FW: Plum Creek Intervention Ownership (SG - 12-00006) and WA State Parks and

Recreation Commission

Follow Up Flag: Follow up Flag Status: Flagged

Hi Jeff-

See email below that Parks has no more concerns about the parcel we applied for the Intervening Ownership Segregation.

Thanks!

From: Manning, Terrie (PARKS) [mailto:Terrie.Manning@PARKS.WA.GOV]

Sent: Friday, March 08, 2013 3:46 PM
To: Kari Blanton; David@ConceptEng.com

Cc: Graham, Ken (PARKS); Hahn, Steve (PARKS)

Subject: RE: Plum Creek Intervention Ownership (SG - 12-00006) and WA State Parks and Recreation Commission

Kari,

Thank you for the assignment document. This is very helpful. I have no more concern in this area.

Do you have all the crossings which were assigned to Plum Creek from Burlington Northern mapped for our future reference?

This would help us tremendously.

Thank you,

Terrie Manning
WA State Parks and Recreation Commission
1111 Israel Rd
PO Box 42650
Tumwater, WA 98504-2640
Ph (360) 902-8651
Fax (360) 586-0207

From: Kari Blanton [mailto:Kari.Blanton@plumcreek.com]

Sent: Friday, March 08, 2013 2:06 PM

To: Manning, Terrie (PARKS); David@ConceptEng.com **Cc:** Graham, Ken (PARKS); Hahn, Steve (PARKS)

Subject: RE: Plum Creek Intervention Ownership (SG - 12-00006) and WA State Parks and Recreation Commission

Hi Terrie,

When Burlington Northern deeded the Iron Horse Trail property to WA Parks, they reserved access across it. Then BN assigned that to Plum Creek, so it appears that we do have legal access. I am attaching those documents for reference.

Please let me know if you have any concerns or questions. Thanks!

From: Manning, Terrie (PARKS) [mailto:Terrie.Manning@PARKS.WA.GOV]

Sent: Friday, March 08, 2013 1:43 PM
To: David@ConceptEng.com; Kari Blanton
Cc: Graham, Ken (PARKS); Hahn, Steve (PARKS)

Subject: Plum Creek Intervention Ownership (SG - 12-00006) and WA State Parks and Recreation Commission

Hi David and Kari,

Attached is an aerial showing Plum Creek and Washington State Parks and Recreation Commission's ownership in Sec 35, T21N, R12E.

The Commission's concern with a subdivision would be if the new property owner(s) plan to cross the Iron Horse Trail State Park they will need an easement to do so.

Currently, to my knowledge, Plum Creek does not have authorization to cross this portion of the trail shown in the attached aerial.

If access is desired, please contact me for further information to obtain access.

Thank you for your help in this matter.

Terrie Manning
WA State Parks and Recreation Commission
1111 Israel Rd
PO Box 42650
Tumwater, WA 98504-2640
Ph (360) 902-8651
Fax (360) 586-0207

From: <u>David@ConceptEng.com</u> [mailto:David@ConceptEng.com]

Sent: Thursday, March 07, 2013 1:39 PM

To: Manning, Terrie (PARKS)
Cc: kari.Blanton@plumcreek.com

Subject: Re: Plum Creek Intervention Ownership (SG - 12-00006)

Hi Terrie,

Attached is the title report covering the property. In Schedule B you will see a list of the easements, however you'll see the comment that the legal description is not sufficient to determine the locations. I will forward you the underlying documents in the next email.

I hope this information is helpful.

Sincerely, Dave Hill

On 6 Mar 2013 at 8:54, Manning, Terrie (PARKS) wrote:

```
> Good morning David,
>
> As you can see in the e-mail chain below, I attempted to get some
> questions answered October 15, 2012 regarding the Plum Creek
> Intervention Ownership (SG - 12-00006).
>
>
> Do you have any documentation showing a road easement in S35, T21N, R12E
> (there clearly is a 30' wide road into the parcel). Our other concern
> is where access is desired for each of the three divided parcels.
>
>
> Thank you for any info you are able to provide.
>
>
> Terrie Manning
> WA State Parks and Recreation Commission
> 1111 Israel Rd
> PO Box 42650
> Tumwater, WA 98504-2640
> Ph (360) 902-8651
> Fax (360) 586-0207
>
> From: Jeff Watson [mailto:jeff.watson@co.kittitas.wa.us]
> Sent: Tuesday, March 05, 2013 5:40 PM
> To: Manning, Terrie (PARKS)
> Subject: RE: Plum Creek Intervention Ownership (SG - 12-00006)
>
>
> Good Evening Terrie,
>
>
> It has been something of a wild ride around here since you sent this
> email; we had to place a multitude of work to the side due to personnel
> issues and the need to dedicate the bulk of what resources we had left
> to the County's comprehensive plan compliance effort. I have been doing
> my best to get back on to a regular schedule, but often times it is the
> squeeky wheel method as much as anything else. The applicant called
> about the status of this application today and I need to move it
> forward. Essentially the notice of application is a 15 day period in
> which individuals and agencies may voice their concerns and disseminate
> their requirements based on Federal State and Local law for inclusion
> into a conditional approval or provide grounds for denial. I don't know
> if your questions here ever got answered or there has been any follow up
> on your end; but to a certain degree inasmuch as you are a state agency
> I can probably make something of a case for this being a request for
```

```
> additional information. It is my understanding that the purpose for this
> division is to move a portion of this land into a conservation easement,
> if not into public hands but I do not know the specifics. My Hill's
> information was on the application I provided in the notice, but for
> ease here it is:
>
> David Hill
> Concept Engineering
> 455 Rainier Blvd N.
> Issaquah WA 98027
> 425-392-8055
> david@concepteng.com
>
> I honestly don't know about the access issues as it is the function of
> our Public Works department to address, I will attach the comments they
> provided.
>
>
> Both the farm designation and the property value are a function of the
> Assessor's office (509 962 7501) but my guess would be that there is
> some open space timberland designation at work here which may explain
> both.
>
>
> Again I apologize for the delays, please let me know if you have
> additional questions or comments regarding this application so that we
> are able to facilitate this process.
>
>
> Jeffrey A. Watson
> Planner II
> Kittitas County Public Works
> < http://www.co.kittitas.wa.us/publicworks/default.asp > /Community
> Development Services < http://www.co.kittitas.wa.us/cds/default.asp>
> 411 North Ruby
> Ellensburg WA 98926
> jeff.watson@co.kittitas.wa.us
> 509-933-8274
>
>
> From: Manning, Terrie (PARKS) [mailto:Terrie.Manning@PARKS.WA.GOV]
> Sent: Monday, October 22, 2012 10:02 AM
```

```
> To: Jeff Watson
> Cc: Graham, Ken (PARKS); Hahn, Steve (PARKS); Harmon, Lynn (PARKS)
> Subject: Plum Creek Intervention Ownership (SG - 12-00006)
>
> Good morning Jeff,
> Thank you for the Notice of Application for Plum Creek Timberlands L.C.
>
> Can you provide me with contact information (phone, E-mail, or address)
> for David Hill of Plum Creek Timberlands.
>
> Parks does not currently have any documentation showing a road easement
> in S35, T21N, R12E and there clearly is a 30' wide road into the parcel.
> Our other concern is where access is desired for each of the three
> divided parcels.
>
> The notice shows the subject property is zoned commercial forest yet the
> County Assessor parcel search shows the property type as Farm. Does
> this make sense to you?
>
>
> I often use the county assessor's values as a starting point for
> internal appraisals. This property is 596 acres and the land value is
> only $28,840. Can you tell me how Kittitas County valued the land value
> in this case?
>
> Thank you for all your help.
>
> Terrie Manning; Property Acquisition Specialist
> Washington State Parks and Recreation Commission; Lands Program
> PO Box 42650; 1111 Israel Road
> Olympia, WA 98504-2650
> Phone: (360) 902-8651
          (360) 586-0207
> Fax:
```

David L. Hill, PLS Concept Engineering, Inc. 455 Rainier Boulevard North Issaquah, WA 98027 (425) 392-8055 (425) 392-0108 - Fax

Critical Areas Checklist

Monday, October 15, 2012 Application File Number | SG-12-00006 44 Planner Jeff Watson □ Yes ✓ No Is SEPA required □ Yes ✓ No Is Parcel History required? What is the Zoning? Commercial Forest H_/ \square Yes ✓ No Is Project inside a Fire District? If so, which one? \square Yes ✓ No Is the project inside an Irrigation District? If so, which one? □ Yes ✓ No Does project have Irrigation Approval? Which School District? **Easton School District** ✓ No □ Yes Is the project inside a UGA? If so which one? ✓ No □ _{Yes} Is there FIRM floodplain on the project's parcel? If so which zone? What is the FIRM Panel Number? ✓ No \square Yes Is the Project parcel in the Floodway? ✓ No Does the project parcel contain a shoreline of the State? If so what is the Water Body? What is the designation? ✓ Yes \square No Does the project parcel contain a wetland? If so what type is it? **PEMF** ✓ No □ Yes Does the project parcel intersect a PHS designation? If so, what is the Site Name? □ No If so, what type? Greater than 50%

□ Yes

Does the project parcel abut a DOT road?

If so, which one?

✓ No

Does the project parcel abo	ut a Forest Servi	ce road?	Yes N	lo	
If so, which one?	FS-4100				
Does the project parcel int	ersect an Airpor	t overlay zo	ne ?	es 🔽 No	
If so, which Zone is it	in?				
Does the project parcel int	ersect a BPA rig	ht of way or	line?	es \square No	
If so, which one?		Schultz-Rav	ver		
Is the project parcel in or near a Mineral Resource Land? ☐ Yes ✓ No					
If so, which one?					
Is the project parcel in or near a DNR Landslide area?					
If so, which one?	Multiple See M	ар			
Is the project parcel in or near a Coal Mine area? ☐ Yes ☑ No					
What is the Seismic Design	ation? D1				
Does the Project Application	on have a Title R	eport Attach	ned?		
Does the Project Application	on have a Record	ded Survey A	Attached?		
Have the Current Years Tax	kes been paid?				

From: Doug Campbell <campb@fairpoint.net>
Sent: Friday, October 12, 2012 7:31 PM

To: Jeff Watson

Subject: PC intervening Ownership (SG-00006) comments- QUESTIONS.

Follow Up Flag: Follow up Flag Status: Flagged

A couple of comments:1. Check list indicates no FS roads involved. FS RD 4100 is shown crossing a portion of the section. PC is a Cost Share owner in this road.

- 2. Is legal access to the new parcels required for this type action?
- 3. If so, no legal access for two two parcels is shown or indicated and the land prevents most access between the RR R/W and John Wayne trail (flood area- other ownership). How is this provided for? Or is it?



KITTITAS COUNTY DEPARTMENT OF PUBLIC WORKS

MEMORANDUM

TO: Jeff Watson, Community Development Services

FROM: Christina Wollman, Planner II)

DATE: October 9, 2012

Plum Creek SG-12-00006 SUBJECT:

The Public Works Department has reviewed the Request for Parcel Segregation Application. In order to ensure that it meets current Kittitas County Road Standards, the applicant needs to provide the following prior to final approval:

1. The proposed access with appropriate easement(s) shall be shown and shall conform to applicable Kittitas County Road Standards.

The applicant needs to be aware of the following private road requirements:

- 1. Private Road Certification: Private roads serving any of the lots within this development shall be inspected and certified by a licensed professional engineer for conformance with current Kittitas County Road Standards, 9/6/05 edition. Kittitas County Public Works shall require this road certification to be completed prior to the issuance of a building permit for any of the structures within the proposed plat.
- 2. Private Road Improvements: Access shall be constructed as a Low-Density Private Road. See Kittitas County Road Standards, 9/6/05 edition.
 - a. Access easements shall be a minimum of 60' wide. The roadway shall have a minimum width of 20', with 1' shoulders, for a total width of 22'.
 - b. Minimum centerline radius will be 60'.
 - c. The surface requirement is for a minimum gravel surface depth of 6".
 - d. Maximum grade is 12%.
 - e. Stopping site distance, reference AASHTO.
 - f. Entering site distance, reference AASHTO.
 - g. Maintenance of driveway approaches shall be the responsibility of the owner whose property they serve. The County will not maintain accesses.
 - h. Any further subdivision or lots to be served by proposed access may result in further access requirements.
 - i. All roads located within this development or roads that provide access to this development shall be constructed to current county road standards unless any other maintenance

Page 1 of 2

- agreements, forest service road easements or state easements require higher road standards. The higher of the road standards shall apply.
- j. All easements shall provide for AASHTO radius at the intersection of county road.
- k. A paved apron shall be constructed at the intersection of the proposed private intersection and the county road right of way.
- 3. <u>Cul-de-Sac:</u> A cul-de-sac turn-around having an outside right-of-way easement diameter of at least 110 feet shall be constructed at the closed end of all dead-end roads serving 3 or more lots. The driving surface shall be at least 96 feet in diameter. Cul-de-sacs must also conform to the requirements specified by the 2006 International Fire Code. Contact the Fire Marshal regarding any additional cul-de-sac requirements.
- 4. <u>Private Road Maintenance Agreement</u>: The applicant shall meet all applicable conditions of any pre-established or required Private Road Maintenance Agreements.
- 5. <u>Lot Closure:</u> It is the responsibility of the Professional Licensed Surveyor (PLS) to ensure the lot closures are correct and accurate.
- Access Permit: An approved access permit shall be required from the Department of Public Works prior to creating any new driveway access or performing work within the county road right of way.
- Addressing: Contact the Kittitas County Rural Addressing Coordinator at (509) 962-7523 to
 obtain addresses prior to obtaining a building permit. A parcel cannot receive a building permit
 or utilities until such parcel is identified with a 911 address.
- 8. <u>Fire Protection</u>: Contact the Kittitas County Fire Marshal regarding any additional access requirements for Emergency Response.

Cc:

Subject:

From: Jeff Watson

Sent: Monday, October 08, 2012 11:47 AM

To: Bill Steele; Brenda Larsen; 'Brent Renfrow (Brent.Renfrow@dfw.wa.gov)'; Candie M.

Leader; Christina Wollman; 'Cindy Preston (cindy.preston@dnr.wa.gov)';

'CROSEPACOORDINATOR@ECY.WA.GOV'; 'enviroreview@yakama.com'; Erin Moore; 'Gretchen.Kaehler@DAHP.wa.gov'; Holly Duncan; 'Jan Jorgenson (jorgenja@cwu.edu)'; 'Jessica Lally (jessica@yakama.com)'; 'jmarvin@yakama.com'; J Markell; 'Johnson

Meninick (johnson@yakama.com)'; Julie Kjorsvik; Kim Dawson;

'linda.hazlett@dnr.wa.gov'; Lisa Iammarino; Lisa Lawrence; Mike Johnston; 'nelmsk@cwu.edu'; Patti Johnson; 'russell.mau@doh.wa.gov'; 'Teske, Mark S'; 'rivers@dnr.wa.gov'; 'Thalia Sachtleben (enviroreview@yakama.com)'; 'Tom Justus (tom.justus@doh.wa.gov)'; tribune@nkctribune.com; James Rivard; Erin Moore; 'Allison Kimball (brooksideconsulting@gmail.com)'; tribune@nkctribune.com; J Markell; Mike

Johnston; Jan Ollivier Dan Valoff; Doc Hansen Notice of Application

Attachments: SG-12-00006 Plum Creek Master File Compressed 10.8.2012.pdf

Tracking: Recipient Delivery

Bill Steele

Brenda Larsen

'Brent Renfrow (Brent.Renfrow@dfw.wa.gov)'

Candie M. Leader

Christina Wollman

'Cindy Preston (cindy.preston@dnr.wa.gov)'

'CROSEPACOORDINATOR@ECY.WA.GOV'

'enviroreview@yakama.com'

Erin Moore

'Gretchen.Kaehler@DAHP.wa.gov'

Holly Duncan

'Jan Jorgenson (jorgenja@cwu.edu)'

'Jessica Lally (jessica@yakama.com)'

'jmarvin@yakama.com'

J Markell Failed: 10/8/2012 11:48 AM

'Johnson Meninick (johnson@yakama.com)'

Julie Kjorsvik

Kim Dawson

'linda.hazlett@dnr.wa.gov'

Lisa Iammarino

Lisa Lawrence

Mike Johnston

'nelmsk@cwu.edu'

Patti Johnson

'russell.mau@doh.wa.gov'

1

Recipient Delivery

'Teske, Mark S'

'rivers@dnr.wa.gov'

'Thalia Sachtleben (enviroreview@yakama.com)'

'Tom Justus (tom.justus@doh.wa.gov)'

tribune@nkctribune.com

James Rivard

Erin Moore

'Allison Kimball (brooksideconsulting@gmail.com)'

tribune@nkctribune.com

J Markell

Mike Johnston

Jan Ollivier

Dan Valoff

Doc Hansen

SG-12-00006 Plum Creek

No SEPA Checklist was required with this application

NOTE: SEGREGATIONS HAVE BEEN ELIMINATED FROM THE KITTITAS COUNTY CODE; INTERVENING OWNERSHIP IN STILL PROVIDED FOR AS AN ADMINISTRATIVE PROCESS. THE SEGREGATION APPLICATION FORM HISTORICALLY WAS USED TO ACCOMPLISH THESE LAND USE ACTIONS. INTERVENING OWNERSHIP MAY BE ELIMINATED AS PART OF THE COMPREHENSIVE PLAN COMPLIANCE MEASURES BEING REVIEWED BY THE COUNTY IN THE NEXT TWO MONTHS. SHOULD THESE LAND USE ACTIVITIES BE RETAINED, A NEW FORM AND FEE WILL BE DEVELOPED.

Kittitas County has received the above referenced land use application; see attached. Agencies within the county network may review the application master file via the above link or through EDEN. Agencies outside of the county network may view additional related documentation by following this link:

http://www.co.kittitas.wa.us/cds/landuse.asp and opening the designated file by application number. Comments

http://www.co.kittitas.wa.us/cds/landuse.asp and opening the designated tile by application number. Con within the body of an email are encouraged, but may be submitted as attachments to:

jeff.watson@co.kittitas.wa.us

or via US Mail to:

Jeff Watson 411 North Ruby Suite 2 Ellensburg WA 98926

From: Jeff Watson

Sent: Monday, October 08, 2012 10:09 AM

To:legals@kvnews.comSubject:Publication Request

Attachments: SG-12-00006 Plum Creek Notice of Application Legal.docx

Please publish the attached on: Friday October 12, 2012

Jeffrey A. Watson

Planner II

Kittitas County Public Works/Community Development Services

411 North Ruby

Ellensburg WA 98926

jeff.watson@co.kittitas.wa.us

509-933-8274

From: Jeff Watson

Sent: Monday, October 08, 2012 11:54 AM

To:tribune@nkctribune.comSubject:RE: Publication Request

Attachments: SG-12-00006 Plum Creek Notice of Application Legal.pdf

That's a nice way of saying "hey dummy add the attachement"... I do it all the time... here ya'go, thanks

Jeffrey A. Watson

Planner II

Kittitas County Public Works/Community Development Services

411 North Ruby

Ellensburg WA 98926

jeff.watson@co.kittitas.wa.us

509-933-8274

From: Terry Hamberg [mailto:tribune@nkctribune.com]

Sent: Monday, October 08, 2012 11:47 AM

To: Jeff Watson

Subject: Re: Publication Request

Hi Jeff,

The attachment didn't make it through, could you please resend?

Thank you, Terry Hamberg

=-=-=-=-=-=

Northern Kittitas County Tribune P.O. Box 308 / 807 W. Davis Street, Suite A101 Cle Elum, WA 98922 509-674-2511

<u>tribune@nkctribune.com</u> <u>www.nkctribune.com</u>

On Oct 8, 2012, at 10:10 AM, Jeff Watson wrote:

Please publish the attached on: Thursday, October 11, 2012

Thank You,

Jeffrey A. Watson

Planner II

<u>Kittitas County Public Works/Community Development Services</u>
411 North Ruby
Ellensburg WA 98926
<u>jeff.watson@co.kittitas.wa.us</u>
509-933-8274

Notice: All email sent to this address will be received by the Kittitas County email system and may be subject to public disclosure under Chapter 42.56 RCW and to archiving and review.

message id: 38eb45916c6dcbdac24bb8719d004a14



411 N. Ruby St., Suite 2, Ellensburg, WA 98926 CDS@CO.KITTITAS.WA.US Office (509) 962-7506 Fax (509) 962-7682

"Building Partnerships - Building Communities"

NOTICE OF APPLICATION

Notice of Application: October 12, 2012 Application Received: September 7, 2012 Application Complete: October 5, 2012

Project Name (File Number): Plum Creek Intervening Ownership (SG-12-00006)

Applicant: David Hill for Plum Creek Timberlands L.C., landowner

Location: One tax parcel, located approximately 17 miles northwest of the City of Cle Elum, west of U Fish Road, in Section 35, T21N, R12E, WM in Kittitas County, bearing Assessor's map number 21-12-35000-0001.

Proposal: Landowner Plum Creek Timberlands L.C. has submitted an intervening ownership application to divide the above mentioned parcel into three parcels where it is split by Northern Pacific Railroad and BNSF Railroad right of way. The subject property is zoned Commercial Forest.

Materials Available for Review: The submitted application and related filed documents may be examined by the public at the Kittitas County Community Development Services (CDS) office at 411 N. Ruby, Suite 2, Ellensburg, Washington, 98926, or on the CDS website at http://www.co.kittitas.wa.us/cds/current/administrative-use.asp Phone: (509) 962-7506

Written Comments on this proposal can be submitted to CDS any time prior to 5:00 p.m. on Monday, October 29, 2012. Any person has the right to comment on the application, receive notice of and participate in any hearings, and request a copy of the decision once made.

Under Title 15A.03.080, Title 17.08.327, and Title 17.60B, Intervening Ownership applications are processed in an abbreviated administrative format, which does not involve a public hearing. All comments will be considered in the decision making process, and any person has the right to comment on this application and receive notification of the Community Development Services administrative decision, once made. Appeals to an administrative land use decision may be filed within 10 working days with the board of county commissioners as outline in Chapter 15A.07 of the Kittitas County Code. The current appeal fee is \$500⁰⁰.

Designated Permit Coordinator (staff contact): Jeff Watson, Staff Planner: 509-933-8274; email at jeff.watson@co.kittitas.wa.us

NOTICE OF APPLICATION

Project Name (File Number): Plum Creek Intervening Ownership (SG-12-00006) **Applicant:** David Hill for Plum Creek Timberlands L.C., landowner

Location: One tax parcel, located approximately 17 miles northwest of the City of Cle Elum, west of U Fish Road, in Section 35, T21N, R12E, WM in Kittitas County, bearing Assessor's map number 21-12-35000-0001.

Proposal: Landowner Plum Creek Timberlands L.C. has submitted an intervening ownership application to divide the above mentioned parcel into three parcels where it is split by Northern Pacific Railroad and BNSF Railroad right of way. The subject property is zoned Commercial Forest.

Materials Available for Review: The submitted application and related filed documents may be examined by the public at the Kittitas County Community Development Services (CDS) office at 411 N. Ruby, Suite 2, Ellensburg, Washington, 98926, or on the CDS website at http://www.co.kittitas.wa.us/cds/current/administrative-use.asp Phone: (509) 962-7506

Written Comments on this proposal can be submitted to CDS any time prior to 5:00 p.m. on Monday, October 29, 2012. Any person has the right to comment on the application, receive notice of and participate in any hearings, and request a copy of the decision once made.

Under Title 15A.03.080, Title 17.08.327, and Title 17.60B, Intervening Ownership applications are processed in an abbreviated administrative format, which does not involve a public hearing. All comments will be considered in the decision making process, and any person has the right to comment on this application and receive notification of the Community Development Services administrative decision, once made. Appeals to an administrative land use decision may be filed within 10 working days with the board of county commissioners as outline in Chapter 15A.07 of the Kittitas County Code. The current appeal fee is \$500⁰⁰.

Designated Permit Coordinator (staff contact): Jeff Watson, Staff Planner: 509-933-8274; email at jeff.watson@co.kittitas.wa.us

Notice of Application: October 12, 2012
Application Received: September 7, 2012
Application Complete: May 2, 2011
Publish Daily Record: October 12, 2012
Publish NKC Tribune: October 11, 2012



411 N. Ruby St., Suite 2, Ellensburg, WA 98926 CDS@CO.KITTITAS.WA.US Office (509) 962-7506 Fax (509) 962-7682

"Building Partnerships - Building Communities"

Affidavit of Mailing & Publication

PROPOSAL NAME: Plum Creek Intervening Ownership (SG-12-00006)

NOTIFICATION OF: Notice of Application

NOTIFICATION MAIL DATE: October 12, 2012

NOTIFICATION PUBLISH DATE: October 12, 2012

I certify that the following documentation:

• Notice of Application Plum Creek Intervening Ownership (SG-12-00006)

has been mailed to the attached list of persons and participants, and that proper notification (as attached) has been published in the Legal Newspaper(s) of Record for Kittitas County.

Jeffrey A. Watson County of Kittitas

State of Washington

Subscribed and sworn to before me this 12th day of October, 2012

Kelly J. Carlson

Notary Public for the State of Washington residing

in Ellensburg.

My appointment expires: July 9th, 2014



411 N. Ruby St., Suite 2, Ellensburg, WA 98926 CDS@CO.KITTITAS.WA.US Office (509) 962-7506 Fax (509) 962-7682

"Building Partnerships - Building Communities"

NOTICE OF APPLICATION

Notice of Application: Application Received: October 12, 2012 September 7, 2012 October 5, 2012

Application Complete:

Project Name (File Number): Plum Creek Intervening Ownership (SG-12-00006)

Applicant: David Hill for Plum Creek Timberlands L.C., landowner

Location: One tax parcel, located approximately 17 miles northwest of the City of Cle Elum, west of U Fish Road, in Section 35, T21N, R12E, WM in Kittitas County, bearing Assessor's map number 21-12-35000-0001.

Proposal: Landowner Plum Creek Timberlands L.C. has submitted an intervening ownership application to divide the above mentioned parcel into three parcels where it is split by Northern Pacific Railroad and BNSF Railroad right of way. The subject property is zoned Commercial Forest.

Materials Available for Review: The submitted application and related filed documents may be examined by the public at the Kittitas County Community Development Services (CDS) office at 411 N. Ruby, Suite 2, Ellensburg, Washington, 98926, or on the CDS website at http://www.co.kittitas.wa.us/cds/current/administrative-use.asp Phone: (509) 962-7506

Written Comments on this proposal can be submitted to CDS any time prior to 5:00 p.m. on Monday, October 29, 2012. Any person has the right to comment on the application, receive notice of and participate in any hearings, and request a copy of the decision once made.

Under Title 15A.03.080, Title 17.08.327, and Title 17.60B, Intervening Ownership applications are processed in an abbreviated administrative format, which does not involve a public hearing. All comments will be considered in the decision making process, and any person has the right to comment on this application and receive notification of the Community Development Services administrative decision, once made. Appeals to an administrative land use decision may be filed within 10 working days with the board of county commissioners as outline in Chapter 15A.07 of the Kittitas County Code. The current appeal fee is \$500°.

Designated Permit Coordinator (staff contact): Jeff Watson, Staff Planner: 509-933-8274; email at jeff.watson@co.kittitas.wa.us

BNSF RAILWAY COMPANY PO BOX 961089 FORT WORTH TX 76161-0089

MOUNTAINEERS, THE 7700 SAND POINT WAY NE SEATTLE WA 98115-

STATE OF WASH (PARKS & REC) 7150 CLEANWATER LN **OLYMPIA WA 98504**

PLUM CREEK TIMBER CO L P PO BOX 1990 COLUMBIA FALLS MT 59912-

USA (WNF) WENATCHEE NATIONAL FOREST 215 MELODY LN WENATCHEE WA 98801









Memo Bill Period 10/2012 Advertiser/Client Name
KITTITAS CO PUBLIC WORKS DAILY RECORD/KITTITAS PUB C/O IDAHO STATE JOURNAL RECEIV Total Amount Due *Unapplied Amount 3 Terms of Payment PO BOX 1570 101.22 POCATELLO ID 83204 21 Current Net Amount Due 22 30 Days 60 Days (509) 925-1414 .00 .00 .00 .00 Fax(509) 925-5696 Memo Bill Date 4 Page Number 5 6 Billed Account Number Advertiser/Client Number 10/08/12 Advertising Memo Bill 1 84066 KATHY. 84066

KITTITAS CO PUBLIC WORKS 411 N. RUBY ST, SUITE 1	Amount Paid:
ELLENSBURG WA 98926	Comments:
	Ad #: 767074

Please Return Upper Portion With Payment SAU Size 17| Times Run 11| Newspaper Reference 12|13|14| Description-Other Comments/Charges 19| Gross Amount [20] Net-Amount Rate 16 Billed Units 18 10/12/12 767074 N/AP SG-12-00006 PLUMSTD6 1 LEG2 NOTICE OF APPLICATION 8.60 101.22 11.77 101.22 10/12 IN DR RECEIVE OCT 9 5 787 KITTITAS COUNTY CDS

Statement of Account - Aging of Past Due Amounts

21 Current Net Amount Due 22	30 Days	60 Days	Over 90 Days	*Unapplied Amount	23 Total Amount Due
0.00	0.00	0.00	0.00		101.22

DAILY RECORD/KITTITAS PUB

(509) 925-1414

(0.00) 0.00	UNAPPLIED AMOUNT				ITS ARE INCLUDE	ED IN	OTAL AMOUN	LDUE
24 Invoice	25]		Adv					
	1 Billing Period	Ø 6]	Billed Account Number	7 Advertiser/Client Number	2 Advertiser/Cli	ont Namo	19.4	A 160+1701
767074	10/2012		84066	84066	KITTITAS	CO	PUBLIC	WORK

AFFIDAVIT OF PUBLICATION

State of Washington, County of Kittitas, ss: Tyler Miller being first duly sworn on oath, deposes and says: That he is the Publisher of The Daily Record, a daily newspaper. That said newspaper is a legal newspaper and has been approved as a legal newspaper by order of the superior court in the County in which it is published and it is now and has been for more than six months prior to the date of the publications hereinafter referred to, published in the English language continually as a newspaper in Ellensburg, Kittitas County, Washington, and it is now and during all of said time printed in an true copy of

KITTITAS CO PUBLIC WORKS

N/AP SG-12-00006 PLUM CK

is published in regular issues (and not in supplement form) of said newspaper once a week for a period of 1 consecutive week(s), commencing on the following days.

10/12/2012

All dates inclusive and that such newspaper were regularly distributed to its subscribers during all of said period. That the full amount of the fee charged for the foregoing publication is the sum of \$101.22 the rate of \$8.6 per column inch for each insertion.

Subscribed to me this 15th day of October in the year of 2012

Notary Public in and for The State of Washington Residing at Ellensburg, Washington (SEAL)

Notary Public State of Washington PATSY A TENNEY My Appointment Expires Aug 26, 2013

> Designated Permit Coordinater (staff contact): Jeff Watson, Staff Planner: 509-933-8274: email jeff.watson@co.kittitas.wa.us Notice of Application: October 12, 2012 Application Received: September 7, 2012 Application Complete: May 2, 2011 Publish Daily Record: October 12, 2012 Publish NKC Tribune: October 11, 2012

NOTICE OF APPLICATION

Project Name (File Number):
Plum Creek Intervening
Ownership (SG-12-00006)
Applicant: David Hill for Plum
Creek Timberlands L.C.,
landowner

Location: One tax parcel, located approximately 17 miles northwest of the City of Cle Elum, west of U Fish Road, in Section 35, T21N, R12E, WM in Kittitas County, bearing Assessor's map number 21-12-35000-0001.

Proposal: Landowner Plum Creek Timberlands L.C. has submitted an intervening ownership application to divide the above mentioned parcel into three parcels where it is split by Northern Pacific Railroad and BNSF Railroad right of way. The subject property is zoned Commercial Forest.

Materials Available for Review: The submitted application and related filed documents may be examined by the public at the Kittitas County Community Development Services (CDS) office at 411 N. Ruby, Suite 2, Ellensburg, Washington, 98926, or on the CDS website at http://www.co.kittitas.wa.us/cds /current/administrative-use.asp Phone: (509) 962-7506

Written Comments on this proposal can be submitted to CDS any time prior to 5:00 p.m. on Monday, October 29, 2012. Any person has the right to comment on the application, receive notice of and participate in any hearings, and request a copy of the decision once made.

Under Title 15A.03.080, Title 17.08.327, and Title 17.60B, Intervening Ownership applications are processed in an abbreviated ádministrative format, which does not involve a public hearing. All comments will be considered in the decision making process, and any person has the right to comment on this application and receive notification of the Community Development Services administrative decision, once made. Appeals to an administrative land use decision may be filed within 10 working days with the board of county commissioners as outline in Chapter 15A.07 of the Kittitas County Code. The current appeal fee is \$500.00.



OCT 1 8 2012

KITTITAS COUNTY
CDS

Invoice

Invoice #: 00074661

Date: 10/11/12

Page: 1

Kittitas County Community Development Services 411 N. Ruby, Suite 2 Ellensburg, WA 98926

DATE

DESCRIPTION

AMOUNT

10/11/12

Notice of Application (#SG-12-00006) Plum Creek Intervening Ownership - ran Oct. 11, 2012

\$14.40

Please make check payable to NKC Tribune. To pay this invoice with PayPal (credit card or bank transfer), use tribune@nkctribune.com as the payee and reference the Invoice Number. If a more detailed PayPal Invoice is needed, ask us to send one.

 Sales Tax:
 \$0.00

 Total Amount:
 \$14.40

 Amount
 \$0.00

 Balance Due:
 \$14.40

Terms: Net EOM after EOM

AFFIDAVIT OF PUBLICATION

STATE OF WASHINGTON

COUNTY OF KITTITAS

SS

JANA E. STONER, being duly sworn on oath, deposes and says that she is the publisher of the NORTHERN KITTITAS COUNTY TRIBUNE, a weekly newspaper. That said newspaper is a legal newspaper and has been approved as a legal newspaper by order of the Superior Court in the county in which it is published and it is now and has been for more than six months prior to the date of the publications hereinafter referred to, published in the English language continually as a weekly newspaper in Cle Elum, Kittitas County, Washington, and is now and during all of said time was published in an office maintained at the aforesaid place of publication of said newspaper. That the annexed is a true copy of

reek Interviewing Duners as it was published in regular issues (and not in supplement form) of said newspaper once a week for a period of consecutive weeks. commencing of 2012 and ending on day of both dates inclusive, and that such newspaper was regularly distributed to its subscribers during all of said period. That the full amount of the fee charged for the foregoing publication is the sum of \$ which amount has been paid in full. Subscribed and sworn to before me this 2012. Notary Public in and for the State of Washington, residing at



County of Kittitas. Expires



KITTITAS COUNTY NOTICE OF APPLICATION

Project Name (File Number): Plum Creek Intervening Ownership (SG-12-00006)

Applicant: David Hill for Plum Creek Timberlands L.C., landowner

Location: One tax parcel, located approximately 17 miles northwest of the City of Cle Elum, west of U Fish Road, in Section 35, T21N, R12E, WM in Kittitas County, bearing Assessor's map number 21-12-35000-0001.

Proposal: Landowner Plum Creek Timberlands L.C. has submitted an intervening ownership application to divide the above mentioned parcel into three parcels where it is split by Northern Pacific Railroad and BNSF Railroad right of way. The subject property is zoned Commercial Forest.

Materials Available for Review: The submitted application and related filed documents may be examined by the public at the Kittitas County Community Development Services (CDS) office at 411 N. Ruby, Suite 2, Ellensburg, Washington, 98926, or on the CDS website at http://w ww.co.kittitas.wa.us/cds/current /administrative-use.asp Phone: (509) 962-7506

Written Comments on this proposal can be submitted to CDS any time prior to 5:00 p.m. on Monday, October 29, 2012. Any person has the right to comment on the application, receive notice of and participate in any hearings, and request a copy of the decision once made.

Under Title 15A.03.080, Title 17.08.327, and Title 17.60B, Intervening Ownership applications are processed in an abbreviated

administrative format, which does not involve a public hearing. All comments will be considered in the decision making process, and any person has the right to comment on this application and renotification of Community Development Services administrative decision, once made. Appeals to an administrative land use decision may be filed within 10 working days with the board of county commissioners as outline in Chapter 15A.07 of the Kittitas County Code. The current appeal fee is \$500.00.

Designated Permit Coordinator (staff contact): Jeff Watson, Staff Planner: 509-933-8274; email at jeff.watson@co.kittitas.wa.us

Notice of Application: October 12, 2012

Application Received: September 7, 2012

Application Complete: May 2, 2011 (Published in the N.K.C. TRIBUNE, Oct. 11, 2012.)



411 N. Ruby St., Suite 2, Ellensburg, WA 98926 CDS@CO.KITTITAS.WA.US Office (509) 962-7506 Fax (509) 962-7682

"Building Partnerships - Building Communities"

NOTICE OF APPLICATION

Notice of Application: Application Received: Application Complete: October 12, 2012 September 7, 2012 October 5, 2012 FILE COPY

Project Name (File Number): Plum Creek Intervening Ownership (SG-12-00006)

Applicant: David Hill for Plum Creek Timberlands L.C., landowner

Location: One tax parcel, located approximately 17 miles northwest of the City of Cle Elum, west of U Fish Road, in Section 35, T21N, R12E, WM in Kittitas County, bearing Assessor's map number 21-12-35000-0001.

Proposal: Landowner Plum Creek Timberlands L.C. has submitted an intervening ownership application to divide the above mentioned parcel into three parcels where it is split by Northern Pacific Railroad and BNSF Railroad right of way. The subject property is zoned Commercial Forest.

Materials Available for Review: The submitted application and related filed documents may be examined by the public at the Kittitas County Community Development Services (CDS) office at 411 N. Ruby, Suite 2, Ellensburg, Washington, 98926, or on the CDS website at http://www.co.kittitas.wa.us/cds/current/administrative-use.asp Phone: (509) 962-7506

Written Comments on this proposal can be submitted to CDS any time prior to 5:00 p.m. on Monday, October 29, 2012. Any person has the right to comment on the application, receive notice of and participate in any hearings, and request a copy of the decision once made.

Under Title 15A.03.080, Title 17.08.327, and Title 17.60B, Intervening Ownership applications are processed in an abbreviated administrative format, which does not involve a public hearing. All comments will be considered in the decision making process, and any person has the right to comment on this application and receive notification of the Community Development Services administrative decision, once made. Appeals to an administrative land use decision may be filed within 10 working days with the board of county commissioners as outline in Chapter 15A.07 of the Kittitas County Code. The current appeal fee is \$500°.

Designated Permit Coordinator (staff contact): Jeff Watson, Staff Planner: 509-933-8274; email at jeff.watson@co.kittitas.wa.us

NOTICE OF APPLICATION

Project Name (File Number): Plum Creek Intervening Ownership (SG-12-00006) **Applicant:** David Hill for Plum Creek Timberlands L.C., landowner

Location: One tax parcel, located approximately 17 miles northwest of the City of Cle Elum, west of U Fish Road, in Section 35, T21N, R12E, WM in Kittitas County, bearing Assessor's map number 21-12-35000-0001.

Proposal: Landowner Plum Creek Timberlands L.C. has submitted an intervening ownership application to divide the above mentioned parcel into three parcels where it is split by Northern Pacific Railroad and BNSF Railroad right of way. The subject property is zoned Commercial Forest.

Materials Available for Review: The submitted application and related filed documents may be examined by the public at the Kittitas County Community Development Services (CDS) office at 411 N. Ruby, Suite 2, Ellensburg, Washington, 98926, or on the CDS website at http://www.co.kittitas.wa.us/cds/current/administrative-use.asp Phone: (509) 962-7506

Written Comments on this proposal can be submitted to CDS any time prior to 5:00 p.m. on Monday, October 29, 2012. Any person has the right to comment on the application, receive notice of and participate in any hearings, and request a copy of the decision once made.

Under Title 15A.03.080, Title 17.08.327, and Title 17.60B, Intervening Ownership applications are processed in an abbreviated administrative format, which does not involve a public hearing. All comments will be considered in the decision making process, and any person has the right to comment on this application and receive notification of the Community Development Services administrative decision, once made. Appeals to an administrative land use decision may be filed within 10 working days with the board of county commissioners as outline in Chapter 15A.07 of the Kittitas County Code. The current appeal fee is \$500⁰⁰.

Designated Permit Coordinator (staff contact): Jeff Watson, Staff Planner: 509-933-8274; email at jeff.watson@co.kittitas.wa.us

Notice of Application:
Application Received:
Application Complete:
Publish Daily Record:
Publish NKC Tribune:
October 12, 2012
May 2, 2011
October 12, 2012
October 11, 2012

DAILY RECORD/KITTITAS PUB ORDER CONFIRMATION

Printed at 10/08/12 11:37 by cad18 Salesperson: KATHY ADAMS ______ Status: N Ad #: 767074 Acct #: 84066 Start: 10/12/2012 Stop: 10/12/2012 KITTITAS CO PUBLIC WORKS Times Ord: 1 Times Run: *** 411 N. RUBY ST, SUITE 1 STD6 1.00 X 11.77 Words: 326 ELLENSBURG WA 98926 Rate: LEG2 Cost: 101.22 Class: 0001 LEGAL NOTICES Descript: N/AP SG-12-00006 PLUM CK Contact: Phone: (509) 962-7523 Given by: * Created: cad18 10/08/12 11:11 Fax#: Email: maria.fischer@co.kittitas.wa.us, dora.vanepps@co.kittitas.wa.usLast Cha Agency: PUB ZONE ED TP START INS STOP SMTWTFS DR A 97 S 10/12 97 S 10/12 IN

AUTHORIZATION

Under this agreement rates are subject to change with 30 days notice. In the event of a cancellation before schedule completion, I understand that the rate charged will be based upon the rate for the number of insertions used.

Quote from Daily Record/Kittitas County Publishing (509) 925-1414 This ad will run as quoted unless cancellation is received. Please contact your sales rep 24 hours prior to first run date to cancel order.

Name (print or type)

V

signature)

(CONTINUED ON NEXT PAGE)

DAILY RECORD/KITTITAS PUB ORDER CONFIRMATION (CONTINUED)

Salesperson: KATHY ADAMS Printed at 10/08/12 11:37 by cad18

Acct #: 84066 Ad #: 767074 Status: N

NOTICE OF APPLICATION

Project Name (File Number):
Plum Creek Intervening
Ownership (SG-12-00006)
Applicant: David Hill for Plum
Creek Timberlands L.C.,
landowner

Location: One tax parcel, located approximately 17 miles northwest of the City of Cle Elum, west of U Fish Road, in Section 35, T21N, R12E, WM in Kittitas County, bearing Assessor's map number 21-12-35000-0001.

Proposal: Landowner Plum Creek Timberdands L.C. has submitted an intervening ownership application to divide the above mentioned parcel into three parcels where it is split by Northern Pacific Railroad and BNSF Railroad right of way. The subject property is zoned Commercial Forest.

Materials Available for Review: The submitted application and related filed documents may be examined by the public at the Kittitas County Community Development Services (CDS) office at 411 N. Ruby, Suite 2, Ellensburg, Washington, 98926, or on the CDS website at http://www.co.kittitas.wa.us/cds/current/administrative-use.asp Phone: (509) 962-7506

Written Comments on this proposal can be submitted to CDS any time prior to 5:00 p.m. on Monday, October 29, 2012. Any person has the right to comment on the application, receive notice of and participate in any hearings, and request a copy of the decision once made.

Under Title 15A.03.080, Title 17.08.327, and Title 17.60B, Intervening Ownership applications are processed in an abbreviated administrative format, which does not involve a public hearing. All comments will be considered in the decision making process, and any person has the right to comment on this application and receive notification of the Community Development Services administrative decision, once made. Appeals to an administrative land use decision may be filed within 10 working days with the board of county commissioners as autiline in Chapter 15A.07 of the Kittitas County Code. The current appeal fee is \$500.00.

Designated Permit Coordinator (staff contact): Jeff Watson, Staff Planner: 509-933-8274; email at jeff.watson@co.kittitas.wa.us

Notice of Application:

October 12, 2012
Application Received:

September 7, 2012

Application Complete:

May 2, 2011 Publish Daily Record:

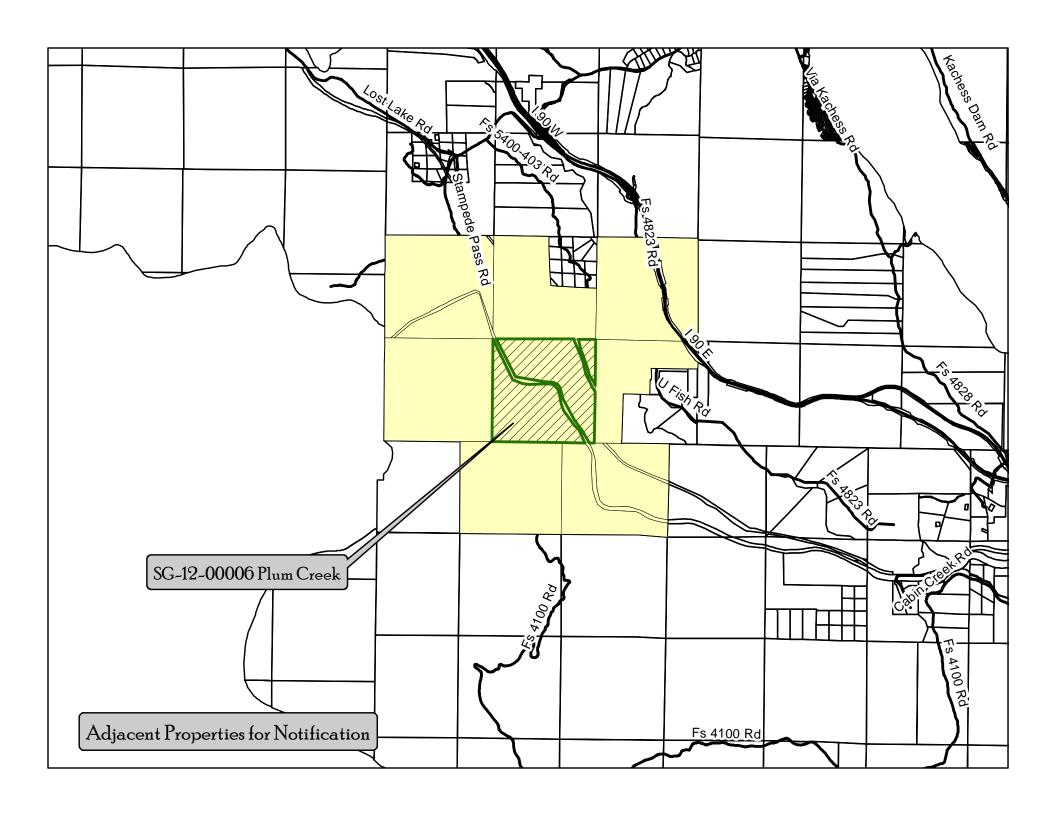
October 12, 2012 Publish NKC Tribune:

October 11, 2012

PLUM CREEK TIMBER CO L P PO BOX 1990 COLUMBIA FALLS MT 59912MOUNTAINEERS,THE 7700 SAND POINT WAY NE SEATTLE WA 98115BNSF RAILWAY COMPANY PO BOX 961089 FORT WORTH TX 76161-0089

USA (WNF) WENATCHEE NATIONAL FOREST 215 MELODY LN WENATCHEE WA 98801

STATE OF WASH (PARKS & REC) 7150 CLEANWATER LN OLYMPIA WA 98504



Jeff Watson

From: Jeff Watson

Sent: Friday, October 05, 2012 9:38 AM

To: David@ConceptEng.com; 'kari.blanton@plumcreek.com'

Cc: Doc Hansen

Subject: SG-12-00006 Plum Creek

Attachments: SG-12-00006 Plum Creek Deem Complete Signed.pdf

SG-12-00006 Plum Creek

The above application has been deemed complete as per KCC 15A 15A.03.040 (see attached). The signed original letter has been sent to the applicant via U.S. Mail to the address provided. Please feel free to contact me if you have any questions.

Jeffrey A. Watson
Planner II

<u>Kittitas County Public Works/Community Development Services</u>
411 North Ruby
Ellensburg WA 98926
<u>jeff.watson@co.kittitas.wa.us</u>
509-933-8274



KITTITAS COUNTY COMMUNITY DEVELOPMENT SERVICES

411 N. Ruby St., Suite 2, Ellensburg, WA 98926 CDS@CO.KITTITAS.WA.US Office (509) 962-7506 Fax (509) 962-7682

"Building Partnerships - Building Communities"

October 5, 2012

Plum Creek Timberlands, L.P. 999 Third Avenue Suite 4300 Seattle WA 98104-4096

RE: Plum Creek Intervening Ownership Administrative Use Permit, SG-12-00006

Dear Applicant,

The application for an Intervening Ownership Administrative Use Permit on Assessors Map Number Parcel 21-12-35000-0001, you submitted on September 7, 2012, has undergone preliminary review by Kittitas County Community Development Services staff and has been deemed complete as of October 5, 2012.

Continued processing of your application will include, but is not limited to, the following actions:

- Preliminary review by Kittitas County staff from various departments, at which time requests for additional or supplemental information may be entertained.
- A Notice of Application will be sent to all adjoining property owners, governmental agencies, and interested persons.
- Consideration of written comments from all adjoining property owners, governmental agencies, and interested persons.
- A Notice of Decision, and a Findings of Fact and Conclusions of Law will be issued. The decision will be final
 unless appealed within 10 working days following the date of issuance.

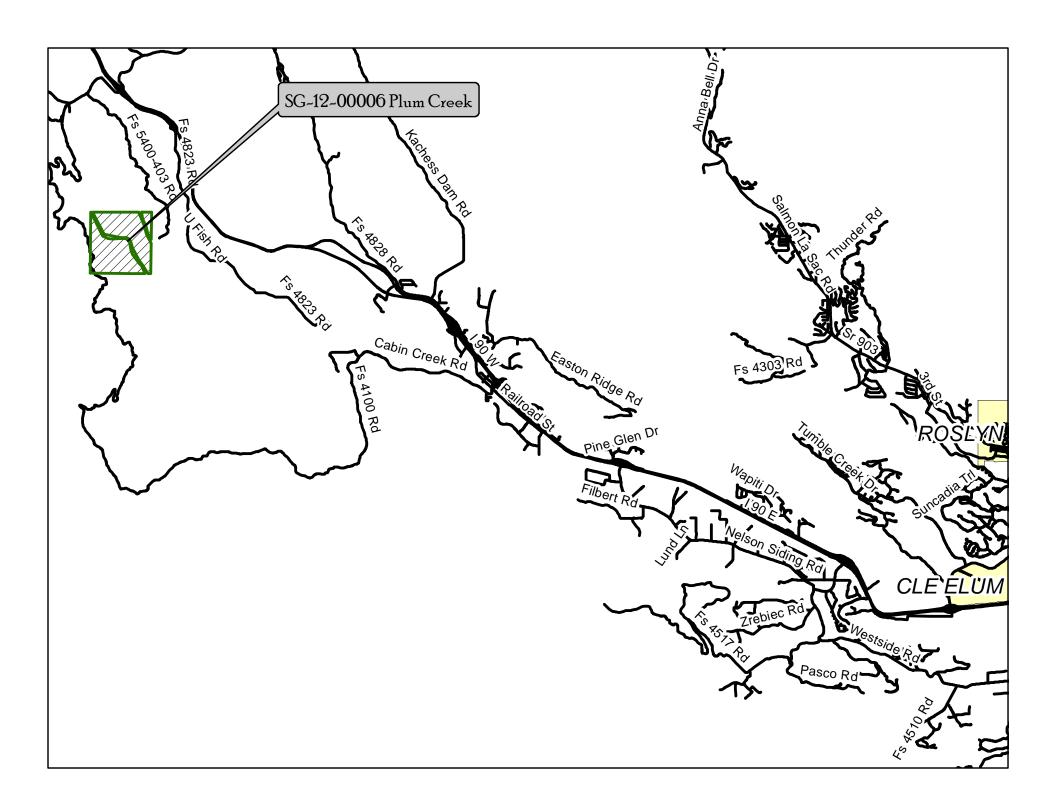
If you have any questions regarding this matter, I can be reached at (509) 933-8274, or by e-mail at jeff.watson@co.kittitas.wa.us

Sincerely.

Jeff Watson Staff Planner

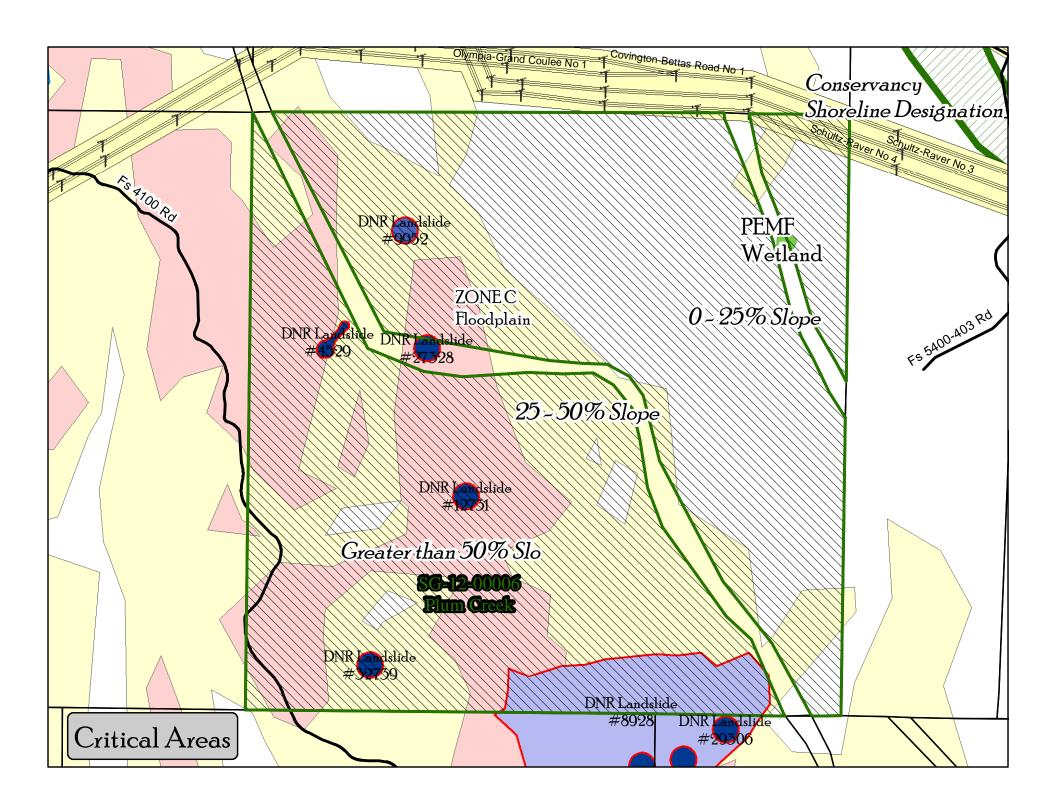
CC via email: David Hill - Concept Engineering @ david@concepteng.com

Karin Blanton - Plum Creek @ kari, blanton@plumcreek.com









Critical Areas Checklist

Monday, October 08, 2012 SG-12-00006 Application File Number 44 Planner Jeff Watson □ Yes ✓ No Is SEPA required □ Yes ✓ No Is Parcel History required? What is the Zoning? Commercial Forest H_/ \square Yes ✓ No Is Project inside a Fire District? If so, which one? \square Yes ✓ No Is the project inside an Irrigation District? If so, which one? □ Yes ✓ No Does project have Irrigation Approval? Which School District? **Easton School District** ✓ No □ Yes Is the project inside a UGA? If so which one? ✓ No □ _{Yes} Is there FIRM floodplain on the project's parcel? If so which zone? What is the FIRM Panel Number? ✓ No \square Yes Is the Project parcel in the Floodway? ✓ No Does the project parcel contain a shoreline of the State? If so what is the Water Body? What is the designation? ✓ Yes \square No Does the project parcel contain a wetland? If so what type is it? **PEMF** ✓ No □ Yes Does the project parcel intersect a PHS designation? If so, what is the Site Name? □ No If so, what type? Greater than 50% □ Yes ✓ No Does the project parcel abut a DOT road? If so, which one?

Does the project parcel abo	ut a Forest Servi	ce road?	✓ Yes	No	
If so, which one?					
Does the project parcel int	ersect an Airpoi	t overlay zo	ne ?	Yes	✓ No
If so, which Zone is it	in?				
Does the project parcel int	ersect a BPA rig	ht of way or	· line?	Yes	□ No
If so, which one?		Schultz-Rav	/er		
Is the project parcel in or n	ear a Mineral R	esource Lan	d?	Yes	✓ No
If so, which one?					
Is the project parcel in or n	ear a DNR Land	slide area?		Yes	✓ No
If so, which one?	Multiple See M	ар			
Is the project parcel in or n	ear a Coal Mine	area?	\square Yes	✓ No)
What is the Seismic Design	ation? D1				
Does the Project Application	on have a Title R	eport Attac	hed?		
Does the Project Application	on have a Recor	ded Survey /	Attached?		
Have the Current Years Tax	kes been paid?				



U.S. Fish & Wildlife Service

National Wetlands Inventory

Branch of Resource and Mapping Support

Enter Classification code: (Example: L1UB1Hx)

For geographically specific information* (optional), please enter a State code: (Example: **TX** for Texas)

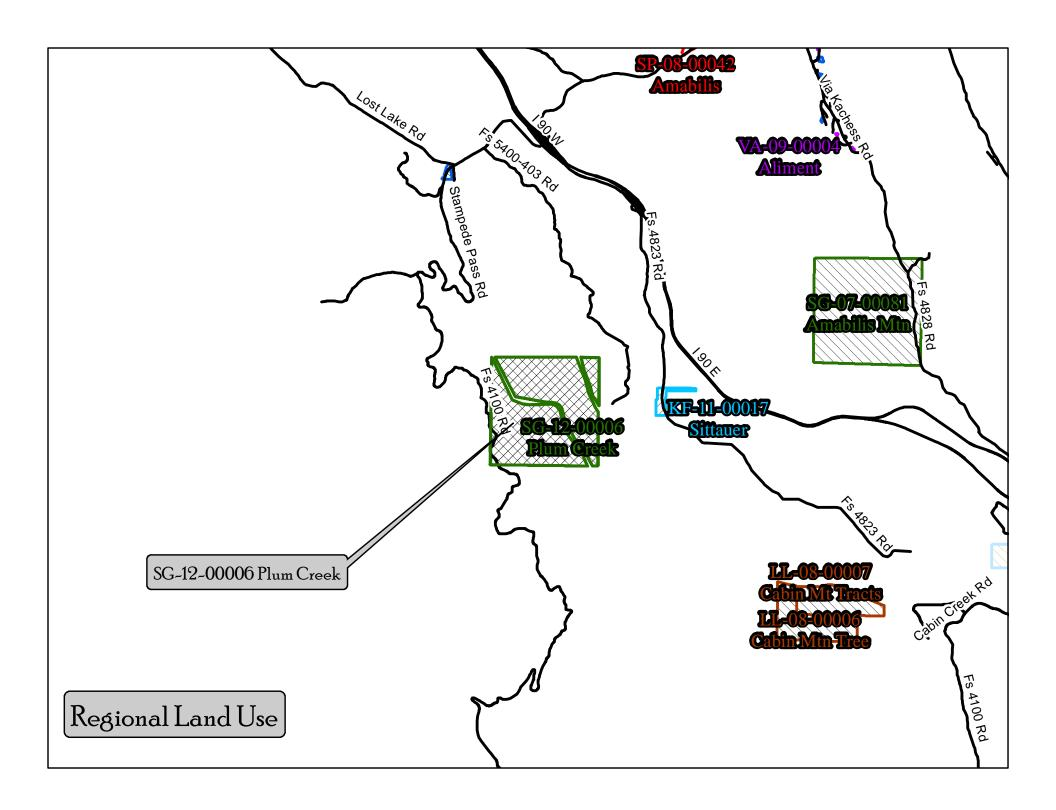
Description for code **PEMF**:

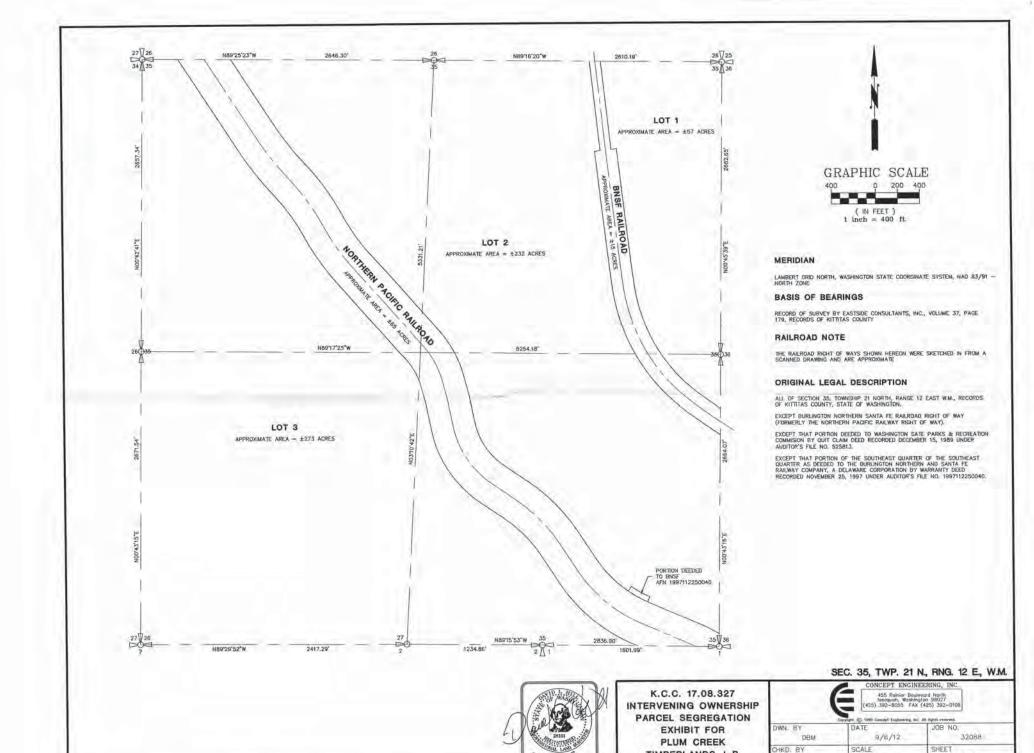
- P System PALUSTRINE: The Palustrine System includes all nontidal wetlands dominated by trees, shrubs, emergents, mosses or lichens, and all such wetlands that occur in tidal areas where salinity due to ocean derived salts is below 0.5 ppt. Wetlands lacking such vegetation are also included if they exhibit all of the following characteristics: 1. are less than 8 hectares (20 acres); 2. do not have an active wave-formed or bedrock shoreline feature; 3. have at low water a depth less than 2 meters (6.6 feet) in the deepest part of the basin; 4. have a salinity due to ocean-derived salts of less than 0.5 ppt. Subsystem:
- **EM** Class **EMERGENT**: Characterized by erect, rooted, herbaceous hydrophytes, excluding mosses and lichens. This vegetation is present for most of the growing season in most years. These wetlands are usually dominated by perennial plants.

Subclass:

Modifier(s):

F WATER REGIME **Semipermanently Flooded**: Surface water persists throughout the growing season in most years. When surface water is absent, the water table is usually at or very near the land's surface.





TIMBERLANDS, L.P.

1 OF 1

1" = 400"

59-12-00006



KITTITAS COUNTY COMMUNITY DEVELOPMENT SERVICES

411 N. Ruby St., Strite 2, Ellensburg, WA 98926 CDS@CO.KITTITAS.WA.US Office (509) 962-7506 Fax (509) 962-7682

"Building Partnerships Bilding Communities"

K.C.C 17.08.327 – INTERVENING OWNERSHIP

(Segregation of lots 20 acres or larger, as defined by KCC 16.08.015)

Please type or print clearly in ink. Attach additional sheets as necessary. Pursuant to KCC 15A.03.040, a complete application is determined within 28 days of receipt of the application submittal packet and fee. The following items must be attached to the application packet.

REQUIRED ATTACHMENTS

Note: a separate application must be filed for each segregation request.

- □ Unified Site Plan of existing lot lines and proposed lot lines with distances of all existing structures, access points, well heads and septic drainfields.
 □ Signatures of all property owners.
 □ A narrative project description with at minimum the following information: project size, location, water supply, sewage disposal and all qualitative features of the proposal; include every element of the proposal in the description.
 □ SEPA Checklist (if not exempt per KCC 15.04 or WAC 197-11-800)

 Please pick up a copy of the SEPA Checklist if required)

 □ For preliminary approval, please submit a sketch containing the following elements.
 - 1. Identify the boundary of the segregation:
 - a. The boundary lines and dimensions
 - b. Sub-Parcel identification (i.e. Parcels A, B, C or Lots 1, 2, 3, etc.)
 - Show all existing buildings, well heads and drain fields and indicate their distances from the original exterior property lines AND from the proposed property lines. If you have a copy of an original survey, please attach. A new survey will not be needed until preliminary approval has been granted.
 - Provide legal descriptions for each proposed tax parcel and identify by letter or number use on the map. Example: Parcel
- A The North 75 feet of the West 400 feet of the Southwest quarter of the Southwest quarter of the Southwest quarter of Section 02; Township 20 North; Range 16 East; W.M.; Except the West 30 feet thereof for roads.
- For final approval (not required for initial application): submit a recorded survey with legal description.

APPLICATION FEES:

630.00 Kittitas County Community Development Services (KCCDS)
115.00 Kittitas County Department of Public Works

130.00 Kittitas County Fire Marshal

\$875.00 Total fees due for this application (One check made payable to KCCDS)



6.	Property size: ± 562 ACRES	(acres)
5.	Legal description of property (attach additional sheets as necessary):	
	City/State/ZIP:	-
	Address:	
4.	Street address of property:	
	Email Address:	
	Day Time Phone:	_
	City/State/ZIP:	
	Mailing Address:	_
	Name:	_
3.	Name, mailing address and day phone of other contact person If different than land owner or authorized agent.	
	Email Address: DAVID @ COHCLETENG. COLM	1
	Day Time Phone: 425. 392.8055	_
	City/State/ZIP: 155AQUAH, WA. 98027	_
	Mailing Address: 455 RAILIER BLVD. N.	-
	Agent Name: CONCEPT CHGINERING - DAVE	HILL
	If an authorized agent is indicated, then the authorized agent's signature is required	d for application submittal.
2.	Name, mailing address and day phone of authorized agent, if different from land	THE RESERVE
	Email Address: KARI. BLANTON @ PLUMCREEK	
	City/State/ZIP: SEATLE, WA 98104-40 Day Time Phone: 206. 467. 3661 - KARI BLAN	
	Mailing Address: 999 THIRD AVEHUR - SUIT	
	Name: PLUM CREEK TIMBERLANDS,	
L	Name, mailing address and day phone of land owner(s) of record: Landowner(s) signature(s) required on application form.	
	GENERAL APPLICATION INFORMATION	
	parcels until after preliminary approval has been issued.) Assessor COMPAS Information about the parcels.	e proposed adjusted of new
	An original survey of the current lot lines. (Please do not submit a new survey of the	C Droposed adjusted or now

	Existing and Proposed Lot Inf					
	Original Parcel Number &			New Acreage (Survey Vol.	(1 parcel per line))
	626535			LOT 1	- 57	ACKES
				LOT 2	- 232	ACRES
				hoT3	- 273	ACRES
				-		
				-		
	APPLICANT IS:	OWNER	PURCH	ASER	LESSEE	OTHER
9.	with the information co	ontained in t	his applicat	ion, and that to	the best of my	L I certify that I am famili knowledge and belief suc authority to undertake the
	proposed activities. I h	nereby grant	to the agent	ries to which this	at I possess the	authority to undertake the
	above-described location	n to inspect th	e proposed	and or completed	work	made, the right to enter the
2	above-described location All correspondence and notingent or contact person, as a	n to inspect th ices will be tr	e proposed	and or completed	work	
4	above-described location All correspondence and noti	n to inspect th ices will be tra applicable.	e proposed	and or completed	work	copies sent to the authorize
Sign	above-described location All correspondence and note agent or contact person, as a	n to inspect th ices will be tra applicable.	e proposed	and or completed the Land Owner Signature of	work of Record and of Land Owner of	copies sent to the authorize
Sign:	above-described location All correspondence and noting agent or contact person, as a sature of Authorized Agent: QUIRED if indicated on ap	n to inspect the ices will be transported by the ices will be	ansmitted to	Signature of (Required for	work of Record and of Land Owner of r application sub	Record (date) 9/6/12
Sign:	above-described location All correspondence and noting agent or contact person, as a sature of Authorized Agent: QUIRED if indicated on ap	n to inspect the ices will be transported by the ices will be	ansmitted to	Signature of (Required for	work of Record and of Land Owner of r application sub	Record (date) 9/6/12
Sign: (REC X / Law	above-described location All correspondence and noting agent or contact person, as a sature of Authorized Agent: QUIRED if indicated on ap And Hartin A Assit Manager, Pures FORM MUST BE SIGNED	ices will be trapplicable. complication) (date) 9 Concord	ansmitted to	Signature of (Required for X Land	Land Owner of rapplication sub Mutt	Record (date) 9/b/12
Sign: (REC X / Law	above-described location All correspondence and noting agent or contact person, as a sature of Authorized Agent: QUIRED if indicated on ap And Hartin A Assit Manager, Pures FORM MUST BE SIGNED	ices will be trapplicable. complication) (date) 9 Concord By Communication TO SUB	JNITY DEV	Signature of (Required for X Land LAND ELOPMENT SER	Correction substitute of the correction of the c	Record (date) 9/b/12
Sign: (REC X Lam THI	above-described location All correspondence and noting agent or contact person, as a sature of Authorized Agent: QUIRED if indicated on ap And Hartin A Assit Manager, Pures FORM MUST BE SIGNED	ices will be trapplicable. complication) (date) 9 Concord By Communication TO SUB	Julium Dev	Signature of (Required for X Land ELOPMENT SER O THE ASSESSO	Correction substitute of the correction of the c	Record (date) 9/b/12
Sign: (REC X // Low THI	above-described location All correspondence and notingent or contact person, as a sture of Authorized Agent: QUIRED if indicated on ap An Harry LASSE Moneyar, Plan S FORM MUST BE SIGNED PE	n to inspect the ices will be trapplicable. complication) (date) 9 COMMUNIT	JULIUMITY DEVELOR	Signature of (Required for X far Land ELOPMENT SER O THE ASSESSO S OFFICE REVIEW	Cof Record and of Land Owner of rapplication subsection	Record (date) 9/6/12 (take) 9/6/12 TREASURER'S OFFICE
Sign: (REC X // Low THI	above-described location All correspondence and notingent or contact person, as a ature of Authorized Agent: QUIRED if indicated on ap AL ASSA MONEY, PLANSIS FORM MUST BE SIGNED PE	ces will be trapplicable. (date) 9 CYCCL BY COMMUNIT regation meet	JULITY DEVELORS STHE require	Signature of (Required for X Jan ELOPMENT SERVICE TIMENT SERVICE TIMENT SERVICE TIMENTS OF Kittilas	Cof Record and of Land Owner of rapplication subsection	Record (date) 9/6/12 (take) 9/6/12 TREASURER'S OFFICE
Sign: (REC X // Low THI	above-described location All correspondence and notingent or contact person, as a sture of Authorized Agent: QUIRED if indicated on ap An Harry LASSE Moneyar, Plan S FORM MUST BE SIGNED PE	ces will be trapplicable. (date) 9 CYCCL BY COMMUNIT regation meet	JULY DEVELOR S the require	Signature of (Required for X	Land Owner of rapplication sub Mutter Asset Manage RVICES AND TH R'S OFFICE.	Copies sent to the authorized Record Comittal): (date) 9/6/12 C. Flux Creek E TREASURER'S OFFICE Date: th. 16.08.015).
Sign: (REC X Law THI	above-described location All correspondence and notingent or contact person, as a ature of Authorized Agent: QUIRED if indicated on ap ALASSI MONEY, PLUS SFORM MUST BE SIGNED PE Status:) This Administrative Segi Deed Recording Vol. Card #	n to inspect the ices will be trapplicable. complication) (date) 9 COMMUNITITE TO SUB COMMUNITITE TO SUB Page	JULITY DEVELORS STHE require	Signature of (Required for X Jan ELOPMENT SER O THE ASSESSO S OFFICE REVIEW PARCEL Creation	Land Owner of rapplication subsect Manager RVICES AND THE R'S OFFICE. S REVIEW County Code (C. on Date:	Copies sent to the authorized Record omittal): (date) 9/b/12 C. Then week E TREASURER'S OFFICE Date:
Sign: (REC X // Low THI	above-described location All correspondence and notingent or contact person, as a ature of Authorized Agent: QUIRED if indicated on ap An Harry LASSE Manage, Plan STORM MUST BE SIGNED PE Status 1 This Administrative Segioned Recording Vol.	n to inspect the ices will be trapplicable. complication) (date) 9 COMMUNITITE TENTON TO SUBJECT	JULITY DEVELORS STHE require	Signature of (Required for X Jan Land ELOPMENT SER O THE ASSESSO S OFFICE REVIEW PARCEL Creation Current Zonir	Land Owner of Land Owner of rapplication sub Market Asset Manage EVICES AND TH R'S OFFICE. S REVIEW County Code (C.	Copies sent to the authorized Record Comittal): (date) 9/6/12 C. Flux Creek E TREASURER'S OFFICE Date: th. 16.08.015).

ORIGINAL LEGAL DESCRIPTION - PARENT PARCEL

ALL OF SECTION 35, TOWNSHIP 21 NORTH, RANGE 12 EAST, W.M., RECORDS OF KITTITAS COUNTY, STATE OF WASHINGTON;

SEP 0.7 YOU

EXCEPT THE BURLINGTON NORTHERN SANTA FE RAILROAD RIGHT OF WAY (FORMER STITAS COUNTY THE NORTHERN PACIFIC RAILWAY RIGHT OF WAY);

EXCEPT THAT PORTION DEEDED TO WASHINGTON STATE PARKS & RECREATION COMMISSION BY QUIT CLAIM DEED RECORDED DECEMBER 15, 1989 UNDER AUDITOR'S FILE NO. 525813;

EXCEPT THAT PORTION OF THE SOUTHEAST QUARTER OF THE SOUTHEAST QUARTER AS DEEDED TO BURLINGTON NORTHERN AND SANTA FE RAILWAY COMPANY, A DELAWARE CORPORATION BY WARRANTY DEED RECORDED NOVEMBER 25, 1997 UNDER AUDITOR'S FILE NO. 1997112250040.

INTERVENING OWNERSHIP LOT 1 - LEGAL DESCRIPTION

THAT PORTION OF NORTHEAST QUARTER AND THE SOUTHEAST QUARTER OF SECTION 35,TOWNSHIP 21 NORTH, RANGE 12 EAST, WILLAMETTE MERIDIAN, LYING EASTERLY OF THE FORMER BNSF RAILROAD RIGHT OF WAY THAT WAS DEEDED TO WASHINGTON STATE PARKS & RECREATION COMMISSION BY QUIT CLAIM DEED RECORDED DECEMBER 15, 1989 UNDER AUDITOR'S FILE NO. 525813;

SITUATE IN THE COUNTY OF KITTITAS, STATE OF WASHINGTON.

INTERVENING OWNERSHIP LOT 2 - LEGAL DESCRIPTION

THAT PORTION OF NORTHEAST QUARTER, THE SOUTHEAST QUARTER AND THE NORTHWEST QUARTER OF SECTION 35,TOWNSHIP 21 NORTH, RANGE 12 EAST, WILLAMETTE MERIDIAN, LYING WESTERLY OF THE FORMER BNSF RAILROAD RIGHT OF WAY THAT WAS DEEDED TO WASHINGTON STATE PARKS & RECREATION COMMISSION BY QUIT CLAIM DEED RECORDED DECEMBER 15, 1989 UNDER AUDITOR'S FILE NO. 525813 AND EASTERLY OF THE BURLINGTON NORTHERN SANTA FE RAILROAD RIGHT OF WAY (FORMERLY THE NORTHERN PACIFIC RAILWAY RIGHT OF WAY);

EXCEPT THAT PORTION OF THE SOUTHEAST QUARTER OF THE SOUTHEAST QUARTER AS DEEDED TO BURLINGTON NORTHERN AND SANTA FE RAILWAY COMPANY, A DELAWARE CORPORATION BY WARRANTY DEED RECORDED NOVEMBER 25, 1997 UNDER AUDITOR'S FILE NO. 1997112250040.

SITUATE IN THE COUNTY OF KITTITAS, STATE OF WASHINGTON.

INTERVENING OWNERSHIP LOT 3 - LEGAL DESCRIPTION


THAT PORTION OF NORTHWEST QUARTER, THE SOUTHWEST QUARTER AND THE SOUTHEAST QUARTER OF SECTION 35, TOWNSHIP 21 NORTH, RANGE 12 EAST, WILLAMETTE MERIDIAN, LYING SOUTHWESTERLY OF THE BURLINGTON NORTHERN SANTA FE RAILROAD RIGHT OF WAY (FORMERLY THE NORTHERN PACIFIC RAILWAY RIGHT OF WAY);

SITUATE IN THE COUNTY OF KITTITAS, STATE OF WASHINGTON.

Enter title here

Enter title here





Map Center: Township:21 Range:12 Section:35

Kittitas County Disclaimer

Kittitas County makes every effort to produce and publish the most current and accurate information possible. No warranties, e. the accuracy of the material contained herein and is not responsible for any use, misuse or representations by others regarding





Parcel Matches: (Section/Township/Range = 21-12-35)

Close Window	01		SA #:		
	ы	ose	VVII	ทด	ดพ

1	Property				
Parcel ID		Owner			Мар
626535	FARM	PLUM CREEK TIMBER CO L P	Assessor Information	Treasurer Information	Мар
578736	EXEMPT	STATE OF WASH (PARKS & REC)	Assessor Information	Treasurer Information	Map
568736	EXEMPT \FS RD 130 EASTON	BNSF RAILWAY COMPANY	Assessor Information	Treasurer Information	Мар





Kittitas County Assessor



205 W 5th Ave Suite 101 Ellensburg, WA 98926 Phone: (509)962-7501 Fax: (509)962-7666

Property Summary (Appraisal Details)

Daniel		The same of	
Parcel	Int	orma	tion

626535

596.9

2011

Parcel Number: Map Number:

Situs:

Legal:

Deeded Acres:

Tax Year:

Last Revaluation for

21-12-35000-0001

ACRES 596.90, CD. 5553; SEC. 35, TWP. 21, RGE. 12; ALL SECTION EXC. ALL RR R/W & PTN. SE1/4 SE1/4; 3.47 TAX COMM. **Current Owner:**

Address: City, State:

Zipcode:

Ownership Information

PLUM CREEK TIMBER CO L P

PO BOX 1990

COLUMBIA FALLS MT

59912-

Assessment Data			Market Value		Taxable Value
Tax District:	4	Land:	28,840	Land:	28,840
Land Use/DOR Code:	88	Imp:	0	Imp:	0
Open Space:	YES	Perm Crop:	0	Perm Crop:	0
Open Space Date:	1/1/1975	Total:	28,840	Total:	28.840
Senior Exemption:					

Sales History NO SALES HISTORY RECORDS FOUND

Building Permits

NO ACTIVE PERMITS

5 Year Valuation Information

Year	Billed Owner	Land	Impr.	PermCrop Value	Total	Exempt	Taxable	Taxes
2012	PLUM CREEK TIMBER CO L P	28,840	0	.0	28,840	0	28,840	View Taxes
2011	PLUM CREEK TIMBER CO L P	29,690	C	0	29,690	0	29,690	View Taxes
2010	PLUM CREEK TIMBER CO L P	28,500	.0	0	28,500	0	28,500	View Taxes
2009	PLUM CREEK TIMBER CO L P	28,500	0	0	28,500	0	28,500	View Taxes
2008	PLUM CREEK TIMBER CO L P	28,500	0	0	28,500	0	28.500	View Taxes
2007	PLUM CREEK TIMBER CO L P	28,500	0	0	28,500	0	28,500	View Taxes

Parcel Comments

Number Comment

(1)RM-12/2/97-SEG TO 21-12-3500-0004 CD. 5553-2 PER SEG FORM/SWD, PLUM CREEK SELLING .22@ TO BN INC.

no photo on file

no sketch on file

Filedate: 9/5/2012 6:59:00 PM





Kittitas County Assessor



205 W 5th Ave Suite 101 Ellensburg, WA 98926 Phone: (509)962-7501 Fax: (509)962-7666

Property Summary (Appraisal Details)

Parcel Information

578736

14.73

n/a

Parcel Number: Map Number:

Deeded Acres:

Tax Year:

Last Revaluation for

21-12-35000-0003

Situs:

Legal:

ACRES 14.73, CD.#5553-B; SEC. 35; TWP. 21; RGE. 12; ABANDONED RR R/W

Ownership Information

Current Owner:

STATE OF WASH (PARKS & REC) 7150 CLEANWATER LN

Address: City, State:

OLYMPIA WA

Zipcode:

98504

Assessment Data			Market Value			
Tax District:	4	Land:	100	Land:	0	
Land Use/DOR Code:	40	Imp:	0	Imp:	0	
Open Space:		Perm Crop:	0	Perm Crop:	0	
Open Space Date:		Total:	100	Total:	0	
Senior Exemption:						

Sales History

Book & Page Date # Parcels Price Grantor Grantee 12-01-1989 2855000 16 **BURLINGTON NORTHERN** STATE OF WASH (PARKS & REC)

Number

Building PermitsNO ACTIVE PERMITS

5 Year Valuation Information

Year	Billed Owner	Land	Impr.	PermCrop Value	Total	Exempt	Taxable	Taxes
2012	STATE OF WASH (PARKS & REC)	0	0	0	0	0	0	View Taxes
2011	STATE OF WASH (PARKS & REC)	0		0	0	0	0	View Taxes
2010	STATE OF WASH (PARKS & REC)	0		0	0	0	0	View Taxes
2009	STATE OF WASH (PARKS & REC)	0	0	0	0	0	0	View Taxes
2008	STATE OF WASH (PARKS & REC)	0		0	0	0	0	View Taxes
2007	STATE OF WASH (PARKS & REC)	0	0	0	0	0	0	View Taxes

Parcel Comments

Comment

010190, CANC. 89 FOR 90 TAX

no photo on file no sketch on file

Filedate: 9/5/2012 6:59:00 PM





Kittitas County Assessor



205 W 5th Ave Suite 101 Ellensburg, WA 98926 Phone: (509)962-7501 Fax: (509)962-7666

Property Summary (Appraisal Details)

Parcel Information

568736

Parcel Number: Map Number: Situs:

Legal:

VFS RD 130 EASTON

21-12-35000-0002

ACRES 64.50, CD. 5553-A; SEC. 35, TWP. 21, RGE. 12;

Current Owner:

BNSF RAILWAY COMPANY

Address: City, State:

Zipcode:

PO BOX 961089

Ownership Information

FORT WORTH TX 76161-0089

OPERATING RR R/W

Assessment Data			Market Value		Taxable Value
Tax District:	4	Land:	100	Land:	0
Land Use/DOR Code:	43	Imp:	0	Imp:	0
Open Space:		Perm Crop:	0	Perm Crop:	0
Open Space Date:		Total:	100	Total:	0
Senior Exemption:					

Deeded Acres: 64.5 Last Revaluation for n/a Tax Year:

> Sales History NO SALES HISTORY RECORDS FOUND

> > **Building Permits**

NO ACTIVE PERMITS

5 Year Valuation Information

Year	Billed Owner	Land	Impr.	PermCrop Value	Total	Exempt	Taxable	Taxes
2012	BNSF RAILWAY COMPANY	0	0	0	0	0	0	View Taxes
2011	BNSF RAILWAY COMPANY	0	0	0	0	0	0	View Taxes
2010	BNSF RAILWAY COMPANY	0	.0	0	0	0	0	View Taxes
2009	BNSF RAILWAY COMPANY	0	0	0	0	0	0	View Taxes
2008	BNSF RAILWAY COMPANY	0	0	0	0	0	0	View Taxes
2007	BNSF RAILWAY COMPANY	0	0	0	0	0	0	View Taxes

Parcel Comments

Number

Comment

(2)RM-12/18/98:COMBINE 21-12-3500-0004 CD. 5553-2 & EXCESS RR R/W BECOMING OPERATING & GOING EXEMPT PER DOR 98 FOR 99 (1)RM-12/2/97:CHG LEGAL PER SEG FORM - .22@ BEING BLA'D TO THIS PARCEL IS IN FOREST

no photo on file

no sketch on file

Filedate: 9/5/2012 6:59:00 PM





208 West 9th Avenue, Suite 6
Ellensburg, WA 98926

Phone: (509) 933-4324 Fax: (509) 933-4329

Title Officers: Shandi Garrison

Your Reference: Plum Creek Timberlands, L.P.

Date: April 23, 2012

To: Stewart National Title Services

1420 5th Ave., Suite 500 Seattle, WA 98101

ATTENTION: Charlene Bagaason

Natalie Evans



SUPPLEMENTAL NO. 1

The following information affects the title to the property covered by our Preliminary Commitment, but is not intended to represent a complete report to date:

The legal description has been amended to read as follows:

All of Section 35, Township 21 North, Range 12 East W.M., records of Kittitas County, State of Washington.

EXCEPT the Burlington Northern Santa Fe Railroad right of way (formerly the Northern Pacific Railway right of way).

EXCEPT that portion deed to Washington State Parks & Recreation Commission by Quit Claim Deed recorded December 15, 1989 under Auditor's File No. 525813.

EXCEPT that portion of the Southeast quarter of the Southeast quarter as deeded to the Burlington Northern and Santa Fe Railway Company, a Delaware corporation by Warranty Deed recorded November 25, 1997 under Auditor's File No. 199711250040.

Page 1

Order Number: 29526



208 W. 9th, Suite 6 Ellensburg, WA 98926 (509) 933-4324 Phone ♦ (509) 933-4329 Fax (888) 444-9962 Toll Free

Title Officer:

Shandi Garrison, call direct at (509) 962-0933 or Steve Locati at (509) 962-0925

Reference:

Plum Creek Timberlands, L.P.

Order Number: 29526

	~	SCHEDULE A		
1.	Effective Date: April 10, 2012 at 8:00	AM		
2.	Policy Or Policies To Be Issued: (X) ALTA Owner's Policy, (6/17/06) (X) Standard (-) Extended General Schedule Rate •		Amount: Premium:	To Be Determined
	(Underwriting fee = 10% of premium) Proposed Insured: To Be Determine	d	Tax: Total:	\$ 0.00
	() ALTA Loan Policy () Standard () Extended		Amount:	
	(Underwriting fee = 10% of premium)		Tax: Total:	\$ 0.00

The estate or interest in the land described or referred to in this Commitment and covered herein is:

Fee Simple

4. Title to said estate or interest in said land is at the effective date hereof vested in:

Plum Creek Timberlands, L.P., a Delaware Limited Partnership successor by merger to Plum Creek Timber Company L.P.

5. The land referred to in this commitment is described in Exhibit A

File No.: 29526 0043CG ALTA Commitment (6/17/06) | Page 1 of 10

EXHIBIT "A"

All of Section 35, Township 21 North, Range 12 East W.M., records of Kittitas County, State of Washington.

EXCEPT the Burlington Northern Santa Fe Railroad right of way (formerly the Northern Pacific Railway right of way).

EXCEPT that portion deed to Washington State Parks & Recreation Commission by Quit Claim Deed recorded December 15, 1989 under Auditor's File No. 525813.

EXCEPT that portion of the Southeast quarter of the Southeast quarter as deeded to the Burlington Northern and Santa Fe Railway Company, a Delaware corporation by Warranty Deed recorded November 25, 1997 under Auditor's File No. 1997112250040.

Abbreviated Legal: Being a ptn of Sec 35, Twp 21N, Rge 12E, W.M.

File No.: 29526 0043CG ALTA Commitment (6/17/05) I Page 2 of 10

COMMITMENT FOR TITLE INSURANCE SCHEDULE B

Part I

Schedule B of the policy or policies to be issued will contain exceptions to the following matters unless the same are disposed of to the satisfaction of the Company:

GENERAL EXCEPTIONS

- A. Taxes or assessments, which are not shown as existing llens by the public records.
- B. (i) Unpatented mining claims; (ii) reservations or exceptions in patents or in Acts authorizing the issuance thereof; (iii) water rights, claims or title to water; whether or not the matters described (i), (ii) & (iii) are shown in the public records; (iv) Indian tribal codes or regulations, Indian treaty or aboriginal rights, including easements or equitable servitudes.
- C. Extended coverage exceptions, as follows:
 - (1) Rights or claims of parties in possession not shown by the public records.
 - (2) Easements, claims of easement or encumbrances, which are not shown by the public records.
 - (3) Encroachments, overlaps, boundary line disputes, or other matters which would be disclosed by an accurate survey and inspection of the premises and which are not shown by the public records.
 - (4) Any lien, or right to a lien, for services, labor or material heretofore or hereafter furnished, imposed by law and not shown by the public records.
- Any service, installation, connection, maintenance, tap, capacity, construction or reimbursement charges for sewer, water, electricity or other utilities, or for garbage collection and disposal.
- E. Defects, liens, encumbrances, adverse claims or other matters, if any, created, first appearing in the public records or attaching subsequent to the effective date hereof but prior to the date the proposed insured acquires of record for value the estate or interest or mortgage thereon covered by this commitment.
- F. Any titles or rights asserted by anyone, including but not limited to persons, corporations, governments, or other entities, to tidelands, or lands comprising the shores or bottoms of navigable rivers, lakes, bays, ocean or gulf, or lands beyond the line of the harbor or bulkhead lines as established or changed by the United States Government, or riparian rights, if any.

SPECIAL EXCEPTIONS FOLLOW

File No.: 29526 0043CG ALTA Commitment (6/17/06) I Page 4 of 10

COMMITMENT FOR TITLE INSURANCE SCHEDULE B Part I

SPECIAL EXCEPTIONS

- LIEN OF THE REAL ESTATE EXCISE SALES TAX and surcharge upon any sale of said premises, if unpaid. As of the date herein, the excise tax rate is 1.53% and an additional County Real Estate Excise Tax Affidavit processing fee of \$5.00.
- POTENTIAL TAXES, PENALTIES AND INTEREST incurred by reason of a sale of the land, a change in the use or a withdrawal from the classified use of the property herein described pursuant to RCW 84.26, RCW 84.33 or RCW 84.34.

If the subject property is to continue under the special valuation, the notice of compliance on the forthcoming excise tax affidavit must be properly completed and submitted for approval to the Assessor's office before the time of recordation of the conveyance. Additional time will be required for this process.

If the subject property will <u>not</u> continue under the special valuation, Kittitas County will not accept an instrument of conveyance for recording unless the compensating tax has been paid.

The County Assessor's office requires 15 days advance notice regarding said matter.

 GENERAL TAXES. The first half becomes delinquent after April 30th. The second half becomes delinquent after October 31st.

 Year:
 2012

 Amount billed:
 \$363.46

 Amount paid:
 \$0.00

 Amount due:
 \$363.46

Levy code: 4

Map number: 21-12-35000-0001

Parcel number: 626535
Assessed value of land: \$28,840.00
Assessed value of improvement: \$0.00

4. NOTWITHSTANDING Paragraph 4 of the insuring clauses of the policy, the access coverage provided in Paragraph 4 in part is over U.S. Forest Services roads and/or State of Washington Department of Natural Resources road right-of-way. Said access may be limited in compliance with rules and governing authority of said agencies.

File No.: 29526 0043CG ALTA Commitment (6/17/06) I Page 5 of 10

5. EASEMENT, including terms and provisions contained therein:

Recorded:

October 11, 1944

Recording no.:

180049

In favor of:

United States of America

For:

the right to enter, to erect, maintain, repair, rebuild, operate,

and patrol one or more electric power transmission lines

Affects:

The legal description contained in said easement is not

sufficient to determine its exact location.

6. EASEMENT, including terms and provisions contained therein:

Recorded:

December 14, 1965

Recording no .:

280074

In favor of:

United States of America

For:

ingress and egress over and across said road for all

purposes

Affects:

The legal description contained in said easement is not

sufficient to determine its exact location.

7. EASEMENT, including terms and provisions contained therein:

Recorded:

December 30, 1964

Recording no .:

317936

In favor of:

United States of America transmission lien and access road easement

Affects:

For:

The legal description contained in said easement is not

sufficient to determine its exact location.

8. EASEMENT, including terms and provisions contained therein:

Recorded:

April 27, 1965

Recording no.:

320671

In favor of:

United States of America

For:

easement and rights-of-way for roads

Affects:

The legal description contained in said easement is not

sufficient to determine its exact location.

9. EASEMENT, including terms and provisions contained therein:

Recorded:

May 12, 1970

Recording no .:

360926

In favor of:

United States of America

For:

perpetual easement for a road

Affects:

The legal description contained in said easement is not

sufficient to determine its exact location.

10. EASEMENT, including terms and provisions contained therein:

Recorded:

June 22, 1970

Recording no .:

361728

In favor of:

Burlington Northern Inc., a corporation

For:

a perpetual easement for a road

Affects:

The legal description contained in said easement is not

sufficient to determine its exact location.

File No.: 29526

0043CG ALTA Commitment (6/17/06) | Page 6 of 10

11. EASEMENT, including terms and provisions contained therein:

Recorded: May 15, 1972 Recording no.: 375194

In favor of: Puget Sound Power and Light Company

For: easement agreement

Affects: The legal description contained in said easement is not

sufficient to determine its exact location.

12. EASEMENT, including terms and provisions contained therein:

Recorded: September 2, 1975

Recording no.: 399510

In favor of: United States of America

For: a perpetual easement for a road

Affects: The legal description contained in said easement is not

sufficient to determine its exact location.

13. EASEMENT, including terms and provisions contained therein:

Recorded: May 25, 1985 Recording no.: 486472

In favor of: United States of America

For: a perpetual easement for a road

Affects: The legal description contained in said easement is not

sufficient to determine its exact location.

14. EASEMENT RESULTING FROM Supplemental Final Order and Judgment, in the United States District Court for the Southern District of Indiana, Indianapolis Division, including terms and provisions contained therein:

Cause no.: 1:99-cv-9313-DFH-TAB

In Favor of: AT&T Corporation and AT&T Communications East,

Inc.

For: Permanent telecommunications

Affects: Refer to said instrument for the exact location.

Sald judgment is also recorded under recording no. 200805160046.

SUPPLEMENTAL BY INSTRUMENT:

Recorded: October 19, 2009
Recording No.: 200910190016

15. TERMS, COVENANTS, CONDITIONS AND/OR PROVISIONS contained in an easement

serving said premises, as contained in instrument: Recorded: December 15, 1989

Recording no.: 525813

Said Easement was assigned to Plum Creek Timberlands LP by instrument recorded

December 11, 1991, under Auditor's File No. 545261.

File No.: 29526

0043CG ALTA Commitment (6/17/06) I Page 7 of 10

16. RESERVATIONS AND EXCEPTIONS, including the terms and conditions thereof:

Reserved by: PCTC, Inc., a Delaware corporation

Recorded: June 30, 1989

Recording no.: 521473

Further modification of said Reservations:

Recorded: June 20, 1989

Recording no.: 521474

Further modification of said Reservations:

Recorded: June 20, 1989

Recording no.: 521475

Further modification of said Reservations:

Recorded: May 31, 1991

Recording no.: 539737

Further modification of said Reservations:

Recorded: January 15, 1993

Recording no.: 556252

Further modification of said Reservations:

Recorded: January 15, 1993

Recording no.: 521475

17. A RECORD OF SURVEY and any and all matters relating thereto and disclosed thereby:

Recorded: May 15, 1991

Recording no.: 539320 Book: 17 Page: 108-115

18. PENDENCY OF YAKIMA COUNTY SUPERIOR COURT CAUSE NUMBER 77-2-01484-5, State of Washington Department of Ecology, plaintiff vs. James J. Acquavella, et al, defendants; notice of which is given by Lis Pendens recorded on October 14, 1977 under Auditor's file number 417302 and by supplemental notice of Lis Pendens recorded on June 4, 1980 under Auditor's file number 442263; being an action for the determination of the rights to divert, withdraw, or otherwise make use of the surface waters of the Yakima River Drainage Basin, in accordance with the provisions of Chapters 90.03 and 90.44, Revised Code of Washington.

Attorney for plaintiff: Charles B. Roe, Jr., Senior Assistant Attorney General

NOTE: The policy/policies to be issued include as one of the General Exceptions "Water rights, claims or title to water", the action referred to herein involves such water rights and so will not appear on said policy/policies as a Special Exception.

See next page for notes

File No.: 29526 0043CG ALTA Commitment (6/17/06) I Page 8 of 10

NOTES:

NOTE 1: Upon the cancellation of this commitment, if no transaction is consummated in reliance thereon, the charge shall be reduced to an amount which, in the opinion of the Company, is reasonable compensation for work performed.

NOTE 2: The following charges are for endorsements commonly requested. Should said endorsements be requested these charges will apply and should be collected at the time of closing.

Foundation Endorsement:	\$50.00
Tax:	\$ 4.00
Total:	\$54.00
Datedown Endorsement:	\$50.00
Tax:	\$ 4.00
Total:	\$54.00

NOTE 3: UPON EXAMINATION IT HAS BEEN DETERMINED that the subject property does not meet the underwriting qualifications to receive the coverage provided in the ALTA homeowner's Plus Policy of title insurance for a one to four family residence. The coverage provided for the subject property will be the Standard ALTA Owner's Policy. The policy and any applicable endorsements will be issued at the filed rate.

END OF SPECIAL EXCEPTIONS

File No.: 29526 0043CG ALTA Commitment (6/17/06) I Page 9 of 10

COMMITMENT FOR TITLE INSURANCE

SCHEDULE B

Part II

The following are the requirements to be complied with:

- ITEM (A) Payment to or for the account of the grantors or mortgagors of the full consideration for the estate or interest to be insured.
- ITEM (B) Proper instrument(s) creating the estate or interest to be insured must be executed and duly filed for record
- NOTE: Effective January 1, 1997, and pursuant to amendment of Washington state statutes relating to standardization of recorded documents, the following format and content requirements must be met. Failure to comply may result in rejection of the document by the recorder.

FORMAT:

Margins to be 3" on top of first page, 1" on sides and bottom, 1" on top, sides and bottom of each succeeding page.

Font size of 8 points or larger and paper size of no more than 8 1/2" by 14".

No attachments on pages, such as stapled or taped notary seals, pressure seals must be smudged.

INFORMATION WHICH MUST APPEAR ON THE FIRST PAGE:

Title or titles of document. If assignment or reconveyance reference to auditor's file number or subject deed of trust.

Names of grantor(s) and grantee(s) with reference to additional names on following page(s), if any.

Abbreviated legal description (lot, block, plat name or section, township, range and quarter quarter section for unplatted).

Assessor's tax parcel number(s)

Return address which may appear in the upper left hand 3" top margin

COMMITMENT FOR TITLE INSURANCE

stewart

stewart

title guaranty company

Stewart Title Guaranty Company, a Texas Corporation ("Company"), for a valuable consideration, commits to issue its policy or policies of title insurance, as identified in Schedule A, in favor of the Proposed Insured named in Schedule A, as owner or mortgagee of the estate or interest in the land described or referred to in Schedule A, upon payment of the premiums and charges and compliance with the Requirements; all subject to the provisions of Schedules A and B and to the Conditions of this Commitment.

This Commitment shall be effective only when the identity of the Proposed Insured and the amount of the policy or policies committed for have been inserted in Schedule A by the Company.

All liability and obligation under this Commitment shall cease and terminate six months after the Effective Date or when the policy or policies committed for shall issue, whichever first occurs, provided that the failure to issue the policy or policies is not the fault of the Company.

The Company will provide a sample of the policy form upon request.

This commitment shall not be valid or binding until countersigned by a validating officer or authorized signatory.

IN WITNESS WHEREOF, Stewart Title Guaranty Company has caused its corporate name and seal to be affixed by its duly authorized officers on the date shown in Schedule A.

Countersigned by:

Authorized Countersignature

Stewart Title of Kittitas County

Company

Ellensburg, WA 98926

City, State

stewart

Senior Chairman of the Bo

Chairman of the Board

President

Stewart Title of Kittitas County Ellensburg, Washington

004-UN ALTA Commitment (6/17/06)

File No.: 29526

CONDITIONS

- 1. The term mortgage, when used herein, shall include deed of trust, trust deed, or other security instrument.
- 2. If the proposed Insured has or acquired actual knowledge of any defect, lien, encumbrance, adverse claim or other matter affecting the estate or interest or mortgage thereon covered by this Commitment other than those shown in Schedule B hereof, and shall fail to disclose such knowledge to the Company in writing, the Company shall be relieved from liability for any loss or damage resulting from any act of reliance hereon to the extent the Company is prejudiced by failure to so disclose such knowledge. If the proposed Insured shall disclose such knowledge to the Company, or if the Company otherwise acquires actual knowledge of any such defect, lien, encumbrance, adverse claim or other matter, the Company at its option may amend Schedule B of this Commitment accordingly, but such amendment shall not relieve the Company from liability previously incurred pursuant to paragraph 3 of these Conditions and Stipulations.
- 3. Liability of the Company under this Commitment shall be only to the named proposed Insured and such parties included under the definition of Insured in the form of policy or policies committed for and only for actual loss incurred in reliance hereon in undertaking in good faith (a) to comply with the requirements hereof, or (b) to eliminate exceptions shown in Schedule B, or (c) to acquire or create the estate or interest or mortgage thereon covered by this Commitment. In no event shall such liability exceed the amount stated in Schedule A for the policy or policies committed for and such liability is subject to the insuring provisions and Conditions and Stipulations and the Exclusions from Coverage of the form of policy or policies committed for in favor of the proposed Insured which are hereby incorporated by reference and are made a part of this Commitment except as expressly modified herein.
- 4. This Commitment is a contract to Issue one or more title insurance policies and is not an abstract of title or a report of the condition of title. Any action or actions or rights of action that the proposed Insured may have or may bring against the Company arising out of the status of the title to the estate or interest or the status of the mortgage thereon covered by this Commitment must be based on and are subject to the provisions of this Commitment.
- 5. The policy to be issued contains an arbitration clause. All arbitrable matters when the Amount of Insurance is \$2,000,000 or less shall be arbitrated at the option of either the Company or the Insured as the exclusive remedy of the parties. You may review a copy of the arbitration rules at http://www.alta.org/.



All notices required to be given the Company and any statement in writing required to be furnished the Company shall be addressed to it at P.O. Box 2029, Houston, Texas 77252.

Privacy Policy Notice

WHAT DO THE STEWART TITLE COMPANIES DO WITH YOUR PERSONAL INFORMATION?

Federal and applicable state law and regulations give consumers the right to limit some but not all sharing. Federal and applicable state law regulations also require us to tell you how we collect, share, and protect your personal information. Please read this notice carefully to understand how we use your personal information. This privacy notice is distributed on behalf of the Stewart Title Guaranty Company and its affiliates (the Stewart Title Companies), pursuant to Title V of the Gramm-Leach-Bliley Act (GLBA).

The types of personal information we collect and share depend on the product or service that you have sought through us. This information can include social security numbers and driver's license number.

All financial companies, such as the Stewart Title Companies, need to share customers' personal information to run their everyday business—to process transactions and maintain customer accounts. In the section below, we list the reasons that we can share customers' personal information; the reasons that we choose to share; and whether you can limit this phasing.

Reasons we can share your personal information	Do we share?	Gan you limit this
For our everyday business purposes- to process your transactions and maintain your account. This may include running the business and managing customer accounts, such as processing transactions, mailing, and auditing services, and responding to court orders and legal investigations.	Yes	No
For our marketing purposes- to offer our products and services to you.	Yes	No
For joint marketing with other financial companies	No	We don't share
For our affiliates' everyday business purposes- information about your transactions and experiences. Affiliates are companies related by common ownership or control. They can be financial and nonfinancial companies. Our affiliates may include companies with the Stewart name; financial companies, such as Stewart Title Company	Yes	No
For our affiliates' everyday business purposes- information about your creditworthiness	No	We don't share
For our affiliates to market you	Yes	No
For nonaffiliates to market to you- Nonaffiliates are companies not related by common ownership or control. They can be financial and nonfinancial companies.	No	We don't share

We may disclose your personal information to our affiliates or to nonaffiliates as permitted by law. If you request a transaction with a nonaffiliate, such as a third party insurance company, we will disclose your personal information to that nonaffiliate. [We do not control their subsequent use of information, and suggest you refer to their privacy notices.]

Sharing practices	
How often do the Stewart Title Companies notify me about their practices?	We must notify you about our sharing practices when you request a transaction.
How do the Stewart Title Companies protect my personal information?	To protect your personal information from unauthorized access and use, we use security measures that comply with federal and state law. These measures include computer, file, and building safeguards.
How do the Stewart Title Companies collect my personal information?	We collect your personal information, for example, when request insurance-related services provide such information to us We also collect your personal information from others, such as the real estate agent or lender involved in your transaction, credit reporting agencies, affiliates or other companies.
What sharing can I limit?	Although federal and state law give you the right to limit sharing (e.g., opt out) in certain instances, we do not share your personal information in those instances.

Contact Us.

If you have any questions about this privacy notice, please contact us at: Stewart Title Guaranty, 1980 Post Oak Blvd., Privacy Officer, Houston, Texas 77056.

File No.: 29526

0043CG ALTA Commitment (6/17/06) | Page 3 of 10



KITTITAS COUNTY PERMIT CENTER 411 N. RUBY STREET, ELLENSBURG, WA 98926

RECEIPT NO.: 00015203

COMMUNITY DEVELOPMENT SERVICES

(509) 962-7506

PUBLIC HEALTH DEPARTMENT (509) 962-7698

DEPARTMENT OF PUBLIC WORKS

(509) 962-7523

Account name: 025985

Date: 9/7/2012

Applicant:

PLUM CREEK TIMBERLANDS LP

Type:

check # 18031

Permit Number	Fee Description	Amount
SG-12-00006	ADMINISTRATIVE SEGREGATION	630.00
SG-12-00006	FM ADMINISTRATIVE SEGREGATION	130.00
SG-12-00006	PUBLIC WORKS ADMIN SEG	115.00
	Total:	875.00